

HAOZHEN YANG

Graduation Portfolio of Columbia University, GSAPP

2021-2022



CONTENTS

01 A New American Index-"AfterDams"

Shifting of public perceptions toward dams' lifespan Columbia University- Marco Ferrari's Studio 2021.06-2021.08

02 Studio Island of Earth-"Seismic Field"

Earth Experienced Through the Form of Movement and Energy Columbia University- Bernard Tschumi's Studio 2021.09-2021.12

03 A Think Tank in Los Angeles-

"The Earth Institute (LA)"

A place of experimentation for eco-social issues in LA Columbia University- Galia Solomonoff's Studio 2022.02-2022.05

3

13

19

1

A New American Index-"AfterDams"

Shifting of public perceptions toward dams' lifespan Columbia University- Marco Ferrari's Studio

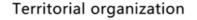
2021



The vast land of the United States breeds abundant water resources, and dams have become a symbol of the prosperity of American industry with the help of topography. For a long time, especially after the WW2, dam construction in the United States has shown a rapid growth.

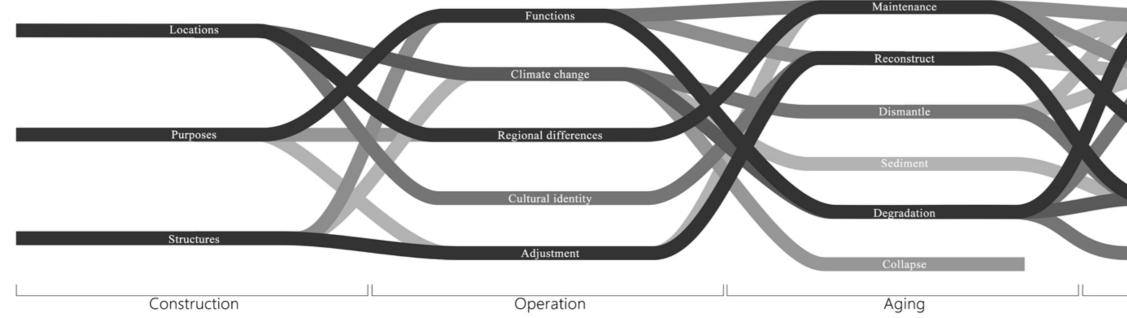
In different regions of the nation, dams play different roles. In addition to hydropower, which gives people the initial impression, they also include many purposes such as water supply, flood control, irrigation, recreation, navigation, fishery and other. Dams have shaped American lifestyles in many ways, and people in different regions have different perceptions of dams.

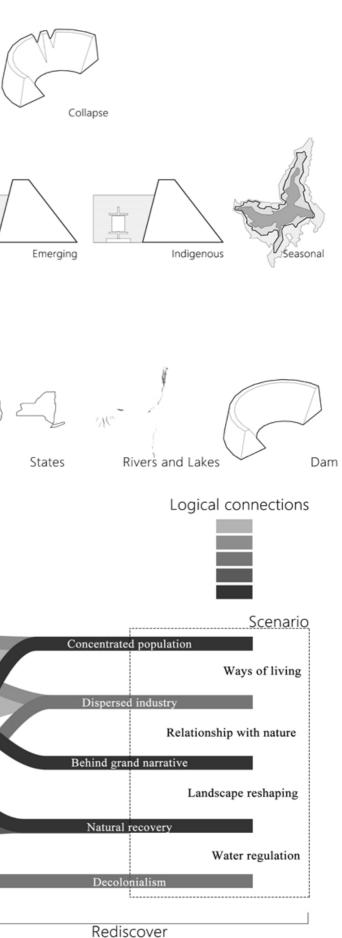
The purpose of this project is to study the roles and impact of dams as massive infrastructures from the relationship between dams and people together with nature all over the United States and in typical regions. The project mainly studies the ages, purposes and storage of dams, so as to analyze the construction of dams in the United States with years and the geographical distribution and density characteristics of various types of dams, and find areas with outstanding characteristics from the drawn map for research to form a territorial organization from the whole nation to river basins, states, counties, rivers, lakes and a single dam. In particular, New York state, Texas and Colorado river basins are selected as samples to describe people's perceptions of dams under different landscape and climate conditions:



Elements

Nation River Basin

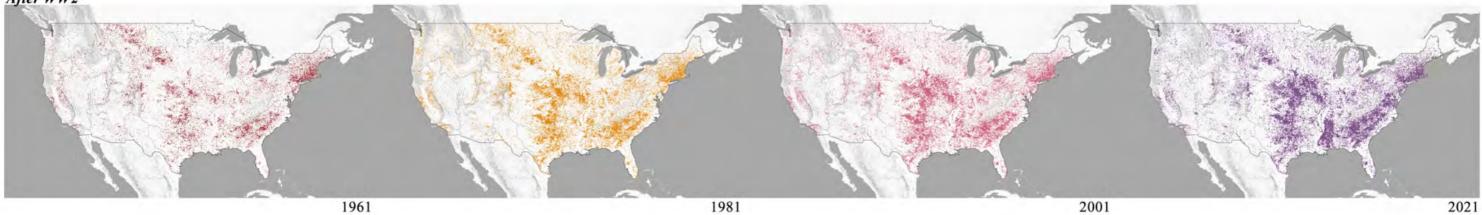


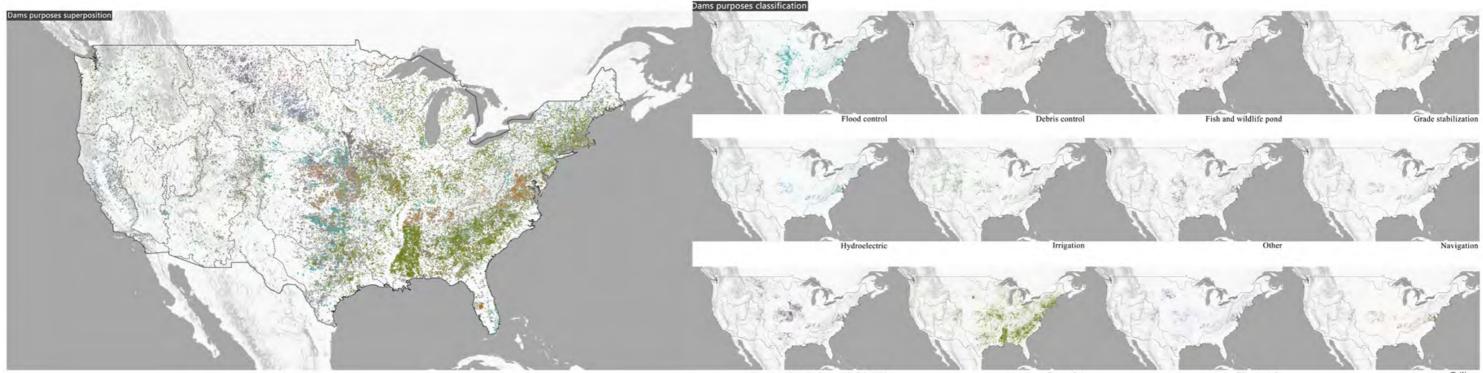


Timeline of US dams construction



After WW2



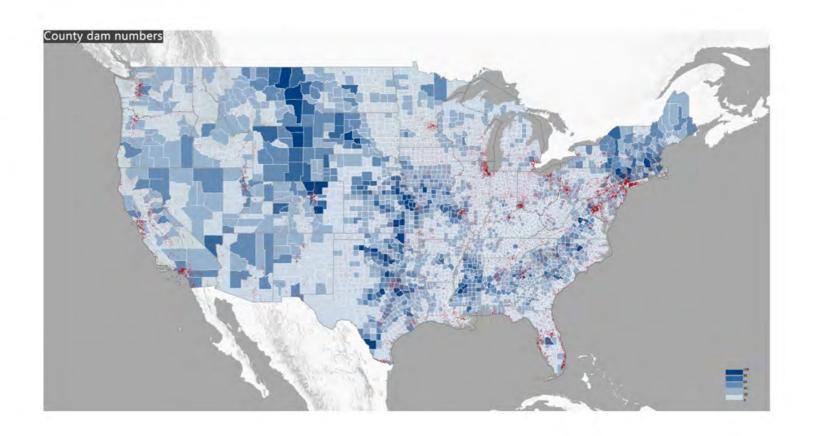


Fire protection, stock or small fish pond

Recreation

1941

Water supply Tailings



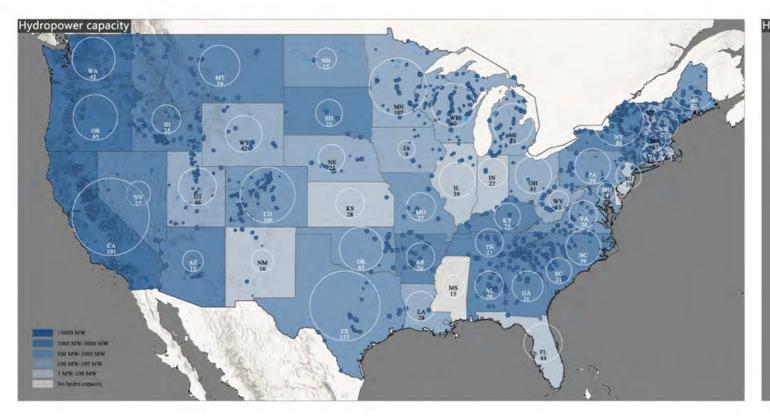
OVERALL TEMPORAL AND SPATIAL DISTRIBUTION

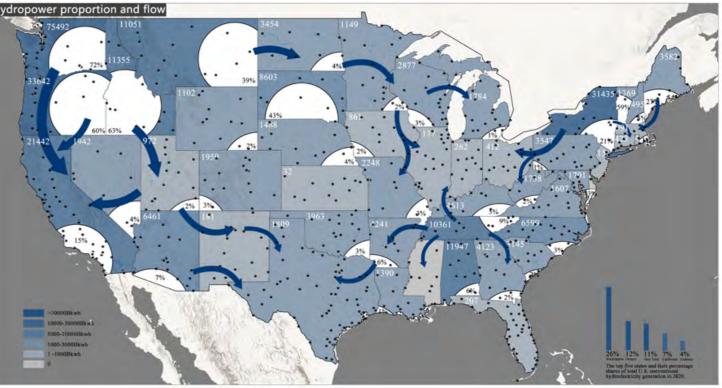
NATIONAL DISTRIBUTION 91000+ DAMS

CONSTRUCTION TIMELINE FROM 1640-2021, ESPECIALLY AFTER WW2

CATEGORY OF PURPOSES 12 TYPES

REGIONAL DIFFERENCES WATERSHEDS/STATES/RIVERS AND LAKES





LAKE DEFOREST DAM



Distribution of water sources Refuting conspiracy theories

Swimming and bathing are disallowed because the water is reserved for potable use on both sides of the state line.

Adrian Leiby's monograph described the conception of the lake, proposed the lake needed to be built soon, before any III-advised new housing developments on the swampy lowlands.

Manhattan

KENISO DAM



Supporting facilities for construction Memorial interaction with the community

Seventeen miles of railroad track were privately built to carry materials from quarries at nearby Cranberry and Silver Lakes to the dam site. A camp for the workers and their families had to be constructed, along with facilities such as schools for their children.

The Rising, a memorial dedicated to the victims of the 9/11 terrorist attacks who were from Westchester County.



Natural landscape and hazards Passage for inland migration The construction simplified and reduced the difficulties of European westward settler

migration. The flood happen at spring cause tremendous amount of damage to the infrastructure because it was a spring breakup flood with enormous amounts of ice.

U D S O

H



The beginning of colonialism Traditional inheritance

The first European to visit the Saratoga lake may have been the Jesuit Isaac Jogues in 1642. The Saint Isaac Jogues Chapel, on the Lake in Stillwater, commemorates his mission.

The sport of rowing has a long history on Saratoga Lake, especially along Fish Creek. This tradition was revived in 1986 with the first Head of the Fish Regatta which, by 2010, had grown to be "the second largest regatta in the country, by volume of boats entered.



Ε

R

V

1

Technological progress, equipment renewal Constant reconstruction with population growth

The reservoir is the water source for the city of Troy, New York.

Facilities for chlorination, metering and the addition of lime to the water were added in 1952. Treatment plant was constructed, which provided fitration and additional supplementation with alum, carbon, potassium permanganate and fluoride.

On May 10th, 2021, construction began to replace the 33-inch and 30-inch main with twin 36-inch water mains that would increase the existing capacity of the mains from around 32 to 35 million gallons per day to 42 to 45 million gallons per day.



CONKLINGVILLE DAM

Artificial reproduction of nature Typical of glacial lake reservoir

A glacial moraine blocked the outflow of the Sacandaga River, forming "Glacial Lake Sacandaga", The rising water eventually found an outlet over a small divide. The outlet gradually eroded, draining the lake. The Conklingville dam was proposed to block this outlet, and nearly restore the configuration of the glacial lake.

"Hudson River-Black River Regulating District" was set up to regulate the flow of the Hudson and Sacandaga Rivers , due to the periodic flood.

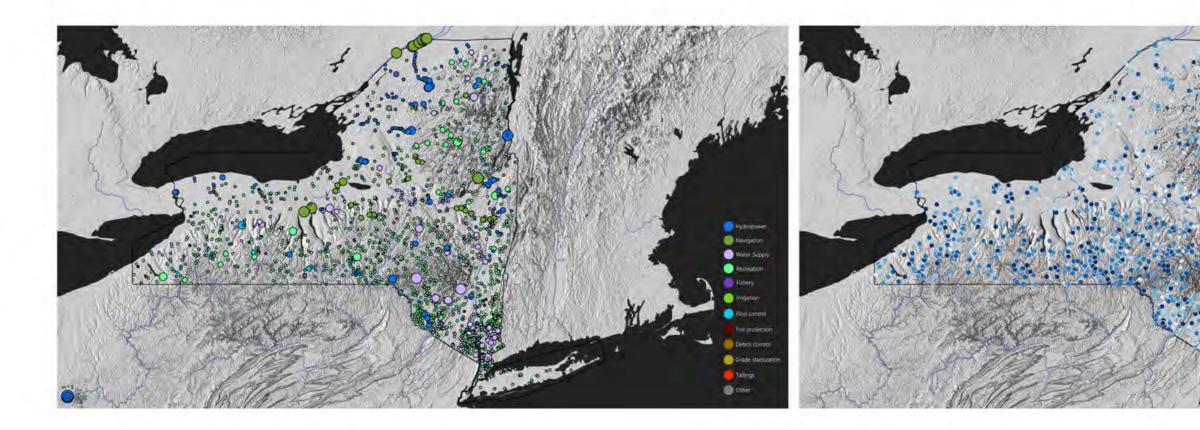
High Peaks Widerness




From abolitionism to commercialization Development history of remote areas In 1848 abolitionist Gerrit Smith gave 200 acresto Wills Hodges, a free black from Virginia, to settle a community with 10 families.


After Blacksville was abandoned, entrepreneurs built two inns, the Merrillsville inn and Loverin Tavern, to serve loggers and hunters.

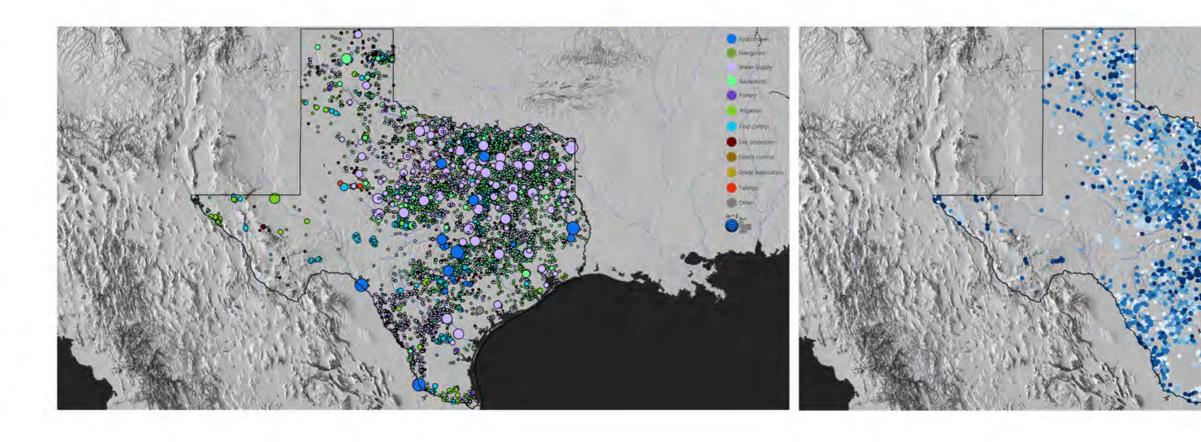
The rise of private automobile use and widespread construction of highways had created wide competition for vacationers

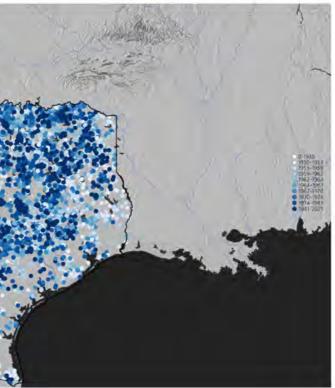


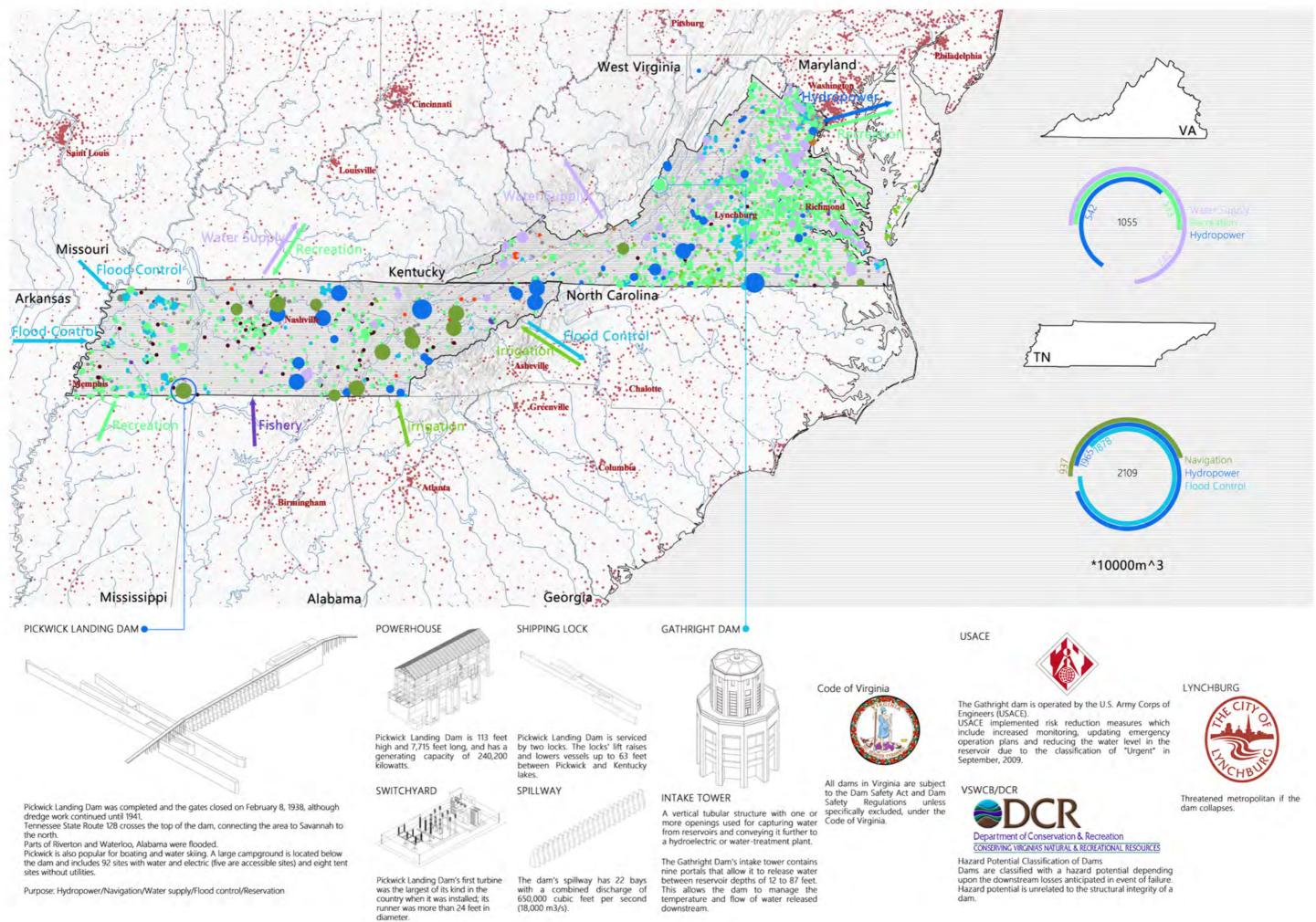


D-1930
1930-1953
1953-1959
1959-1962
1952-1964
1964-1967
1970-1970
1970-1974
1974-1981

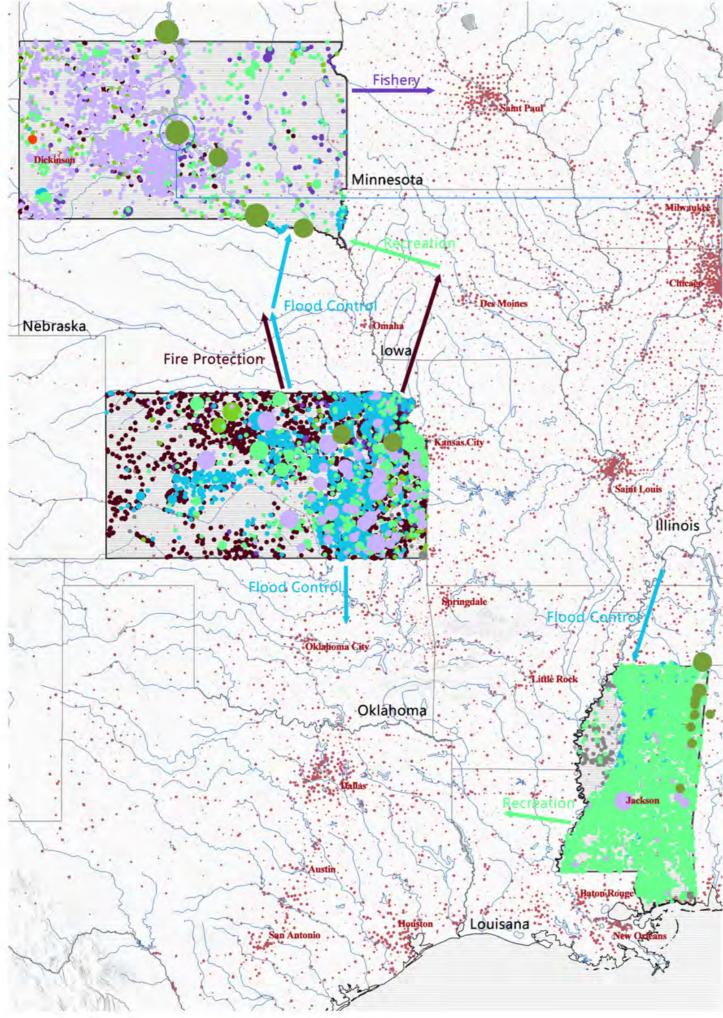









(18,000 m3/s).

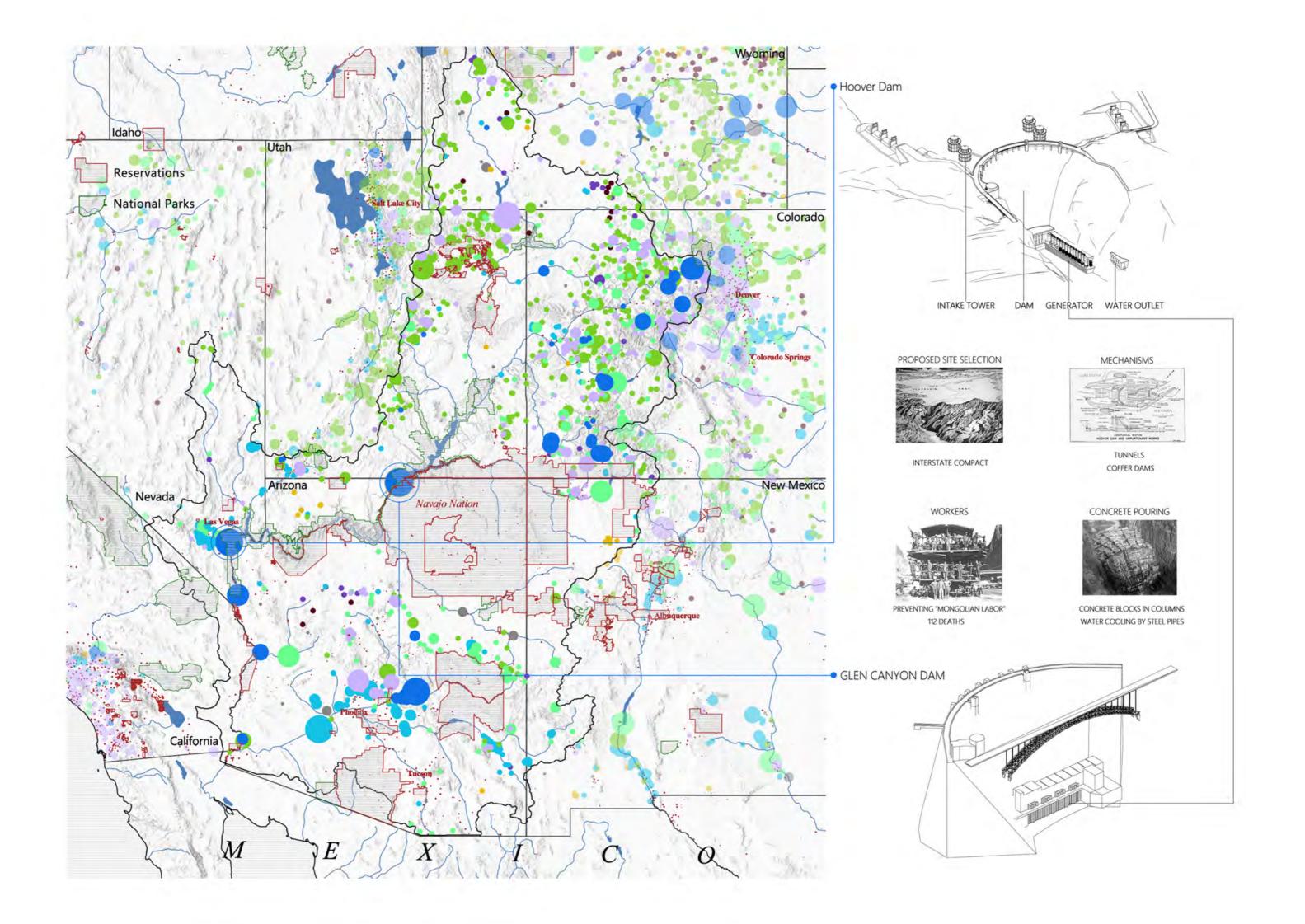


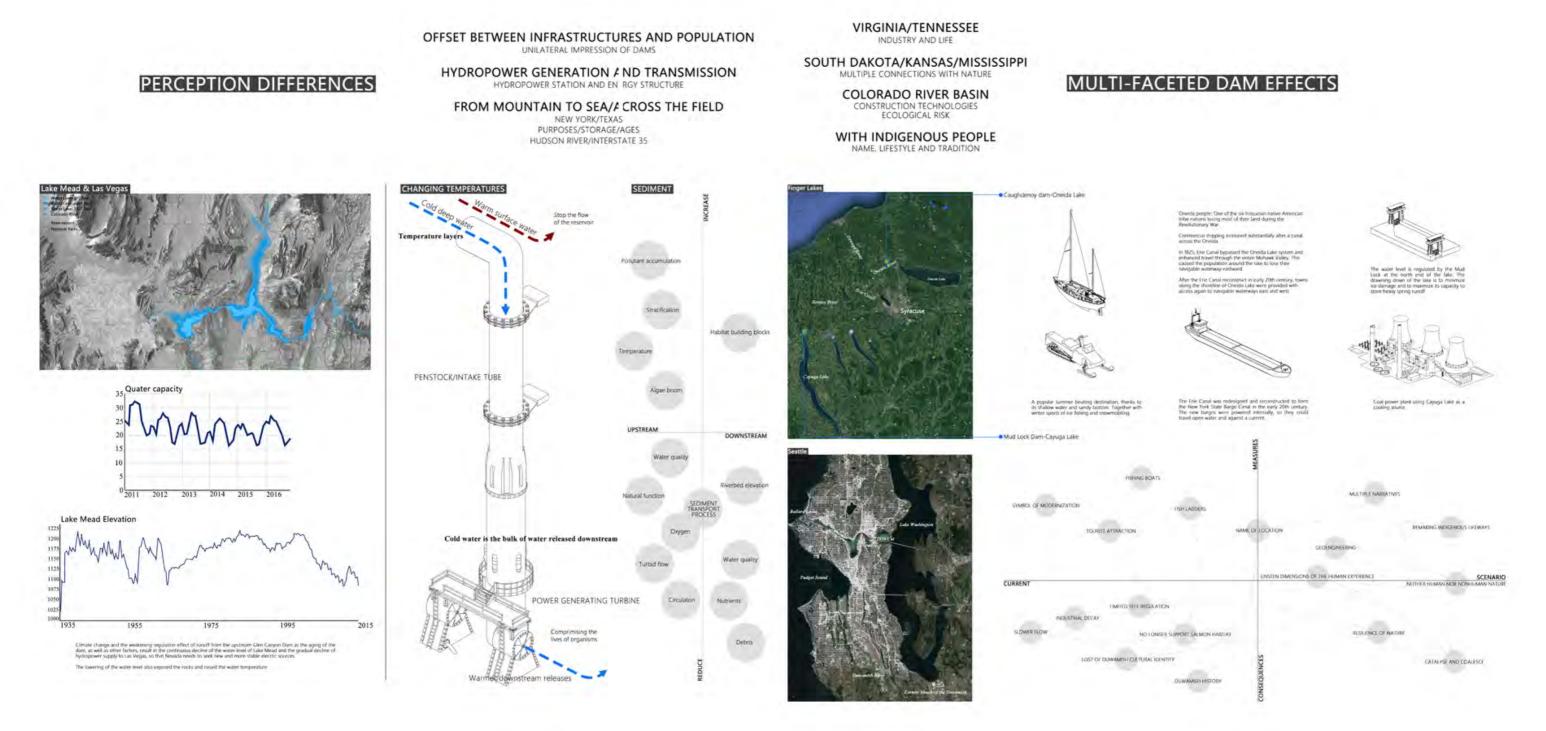


Excessive precipitation in the spring, along with melting snow from the Rocky Mountains forced the dam to open the release gates in 2011.

County north of Vicksburg, Mississippi, within the floodplain of the Mississippi River. It is one of the few hardwood forests remaining in the Mississippi Delta and the only bottomland hardwood national forest in

fall and winter to attract ducks, mainly mallards and wood ducks. It is designed to hold water while trees are dormant. This prevents permanent tree damage






For New York state, the project sets a route along the Hudson River so that a hypothetical city resident can realize the old history of building dams in New York state, together with the change of focus in construction purposes and the distribution of dams according to landscapes from the densely populated Atlantic coast to the glacial lakes in mountain area. Through this, scenarios of shifting in the roles of dams through time can be drawn.

For Texas state, the average distribution and construction purposes, together with the shorter history of building bur larger storage can be highlighted by the supposed linear journey along the 35th national road, showing the relationship between agriculture and cities and dams in the Great Plain of the US. The comprehensive utilization of dams can be explained by the maintenance of dams, corresponding to the dam reconstructions in New York state.

For Colorado river basin, the most powerful symbols of US industry like Hoover dam show sudden increase in hydropower, but the byproducts like destroying fish habitats caused by sediment and increasing water temperature, emerging natural sceneries, impact on indigenous traditions are also severe, reflecting colonialism and fake definition of so called "clean energy". Besides, the climate change and new plans of building dams in tributes also effect the operation of the huge dams. The dismantle problem of dams may be take into consideration.

Other states like Tennessee, Kansas, Virginia, South Dakota and Mississippi also have dams contributing to local characteristics, these cases will help to form more comprehensive and coherent understandings of dams. Indigenous names like Cayuga and Oneida in New York state and Duwamish in Seattle shows the contradiction between modern ways of living and tradition cultural lifestyles, while the divergence was largely caused by the dams' impact on both people and the nature.



Manifesto

Siesmic Field

Hudson River - 42nd Street, New York

Studio Island - "Earth" - Earth Experienced Through the Form of Movement and Energy 2021



Co-operators: Haozhen Yang with Risa Mimura, Zihan Sun, Enfeng Xie

Instructor: Bernard Tschumi with Valeria Paez Cala


Earth as one of the "Four Elements", is long ingnored by people in such Concrete Jungle as New York city. Earthquakes as destructive catastrophis are not easy to get along with in modern lives of urban citizens also. However, earthqukes themselves have the characteristic of duality, combining destruction with creation -- the seismic waves contain huge vibration energy that may can be harvested in the future.


To set an aim of having contrasting perception of the element earth in New York City, this program selects the 42nd Street's Hudson Riverside point as the site, showing the pattern of an archipelago. People in the "Seismic Field" will not only think back on the earthquakes, but also be a member of creating energy that can be used in case major earthquake happens. Together, as an urban activity site, museum and other purposes, the island Earth will lead a new way of discussing the relationship between modern people and the nature.





Location: On the extension of the Concrete Jungle, A contrasting perception of element Earth



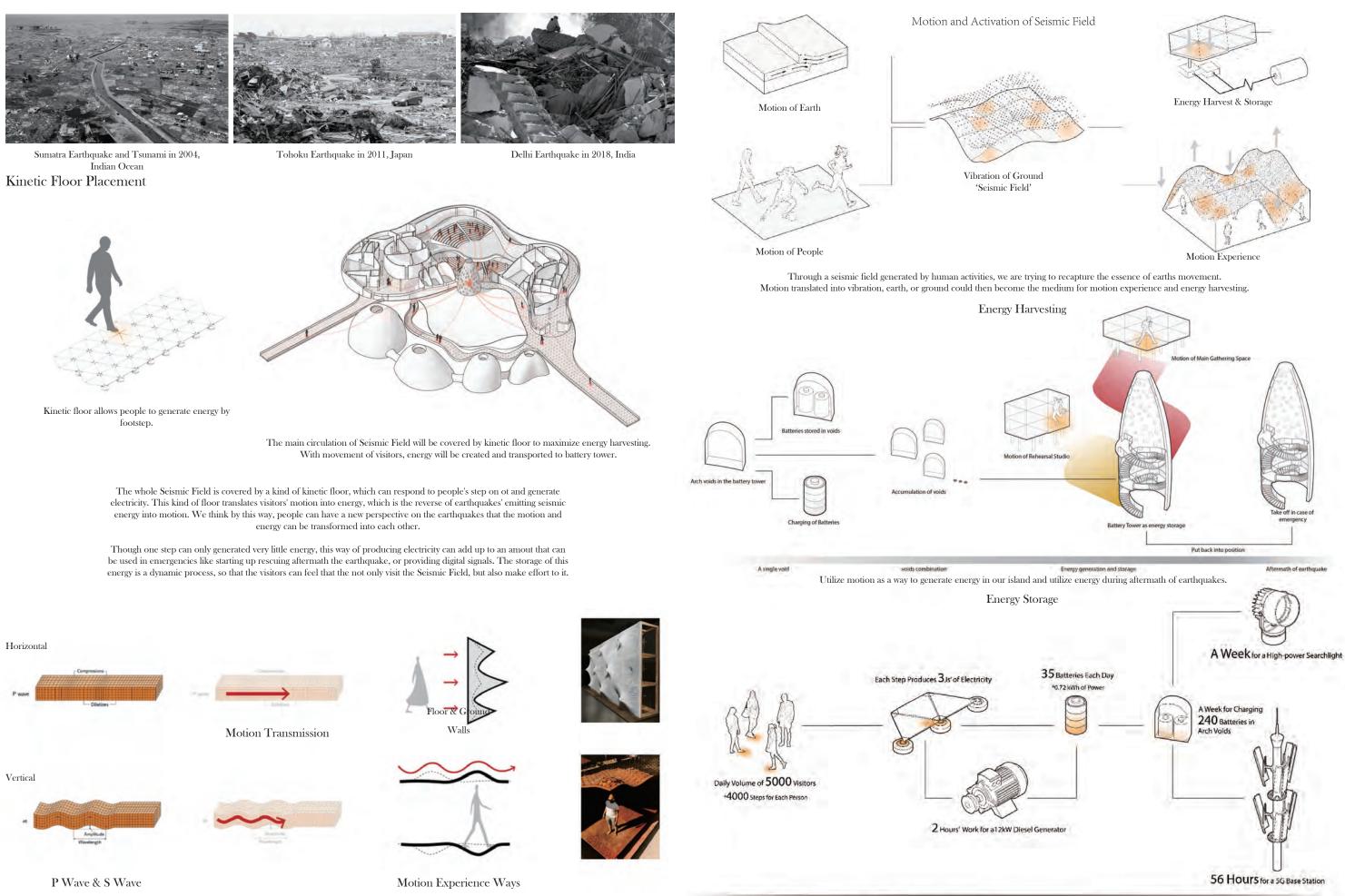








Sumatra Earthquake and Tsunami in 2004, Indian Ocean



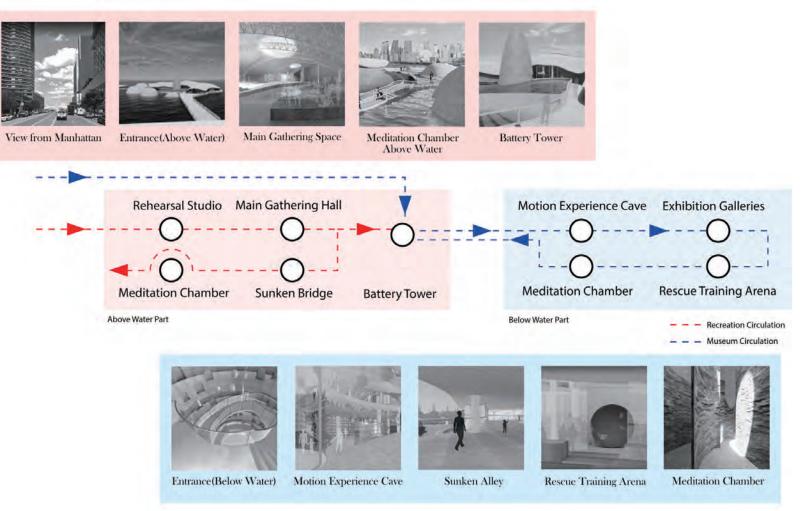
P Wave & S Wave

Horizontal

Vertical

Motion Experiences - Seismic Wave & Motion

Visitors are Attracted to the Island Harvesting Energy Produced by Foodsteps **Constant Charging of Batteries** Work as a Rescue Camp Providing Electricity Visitors will be able to experience the process of generating energy while understanding they will become the one consuming the energy in the future.



Two Circulation Sequences, seperated above water and underwater levels - For general public and internal visitors



Battery Tower - Skylight



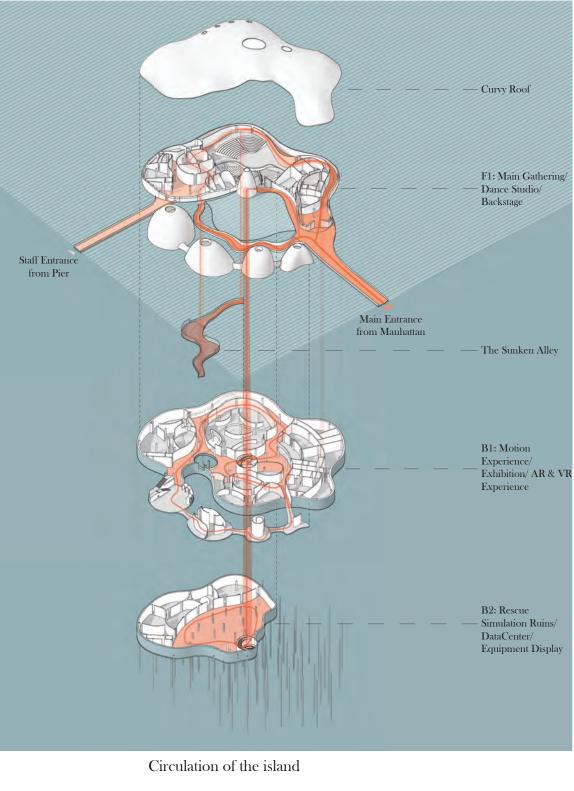
Energy Corridor - Sunken Alley



Battery Tower - Spiral Stairs



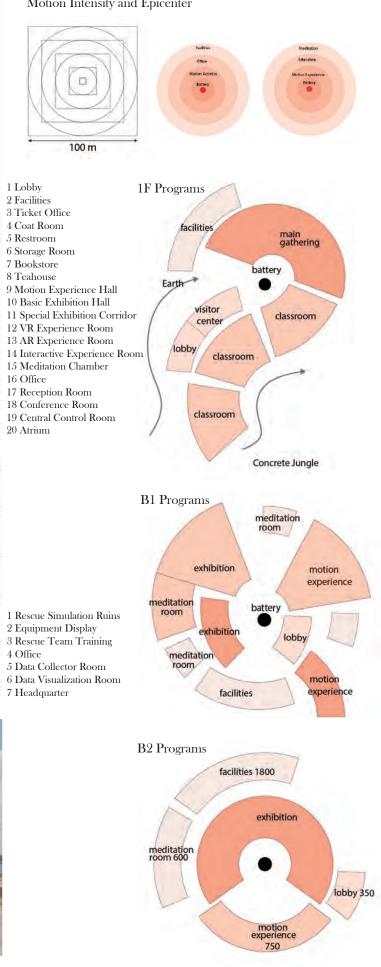
Energy Corridor - Floating Bridge



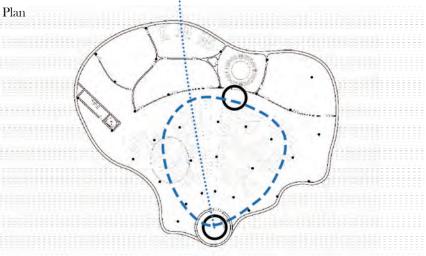
The Seismic Field provides multiple circulations on the archipelago, basically because of the need for the visitors to provide the most vibration by their motions during the visiting. From Manhattan, the Seismic Field is attracting people from the concrete jungle by its somehow organic shape, by which it draws the general public visitors. While those who need to learn the knowledge about earth and earthquake will go deeper into the archipelago.

The Battery Tower is the highest part of the Seismic Field, and it's also the conceptional core of it. By containing batteries the storage of energy is done there. Also, the tower connects the three floors of the main island, and also the above and below water part as the center of circulation.

Another important part of the circulation is the Energy Harvesting Corridor, add up by the two parts, Sunken Alley and Floating Bridge. They link the main island togeter with the minor islands both indoor and on water. Main Gathering Space and Motion Experience Room are the main spaces for people to create and experience motion. These two spaces are linked together by visitors' eyesights. The altrium in the B1 floor also provides an eyesight link passage into the B2 floor Rescue Training Arena and Data Center.

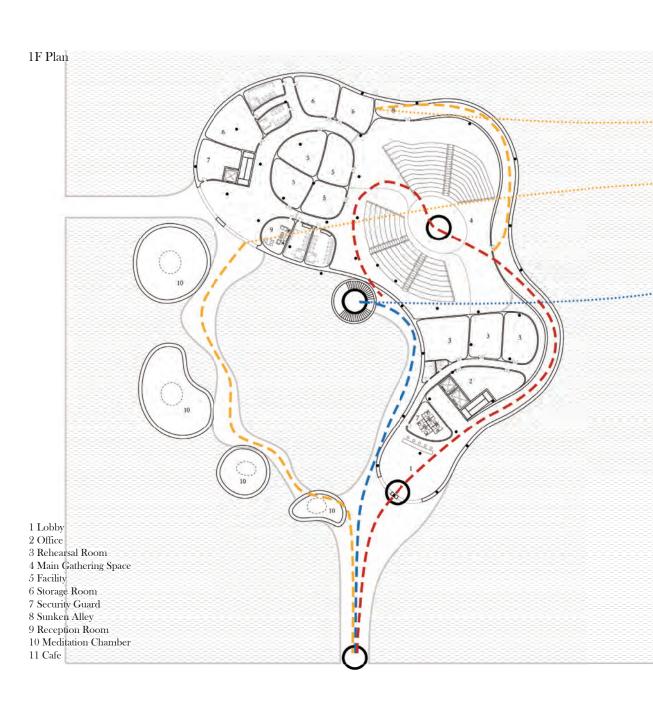


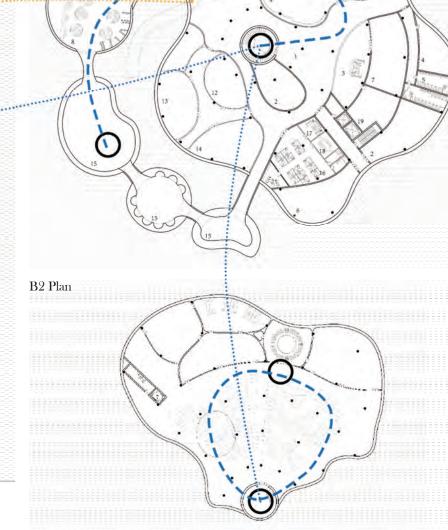
1 Lobby 2 Facilities 16 Office 20 Atrium





In the form of Archipelago, Seismic Field consists of a series of islands surrounding the central battery tower. Seismic Field aims to recapture the nature of earthquake through the duality of recreationaland museum programs. The flowing form of archipelagos provide visitors a contrasting perception of earth from the rigid geometry of concrete jungle.



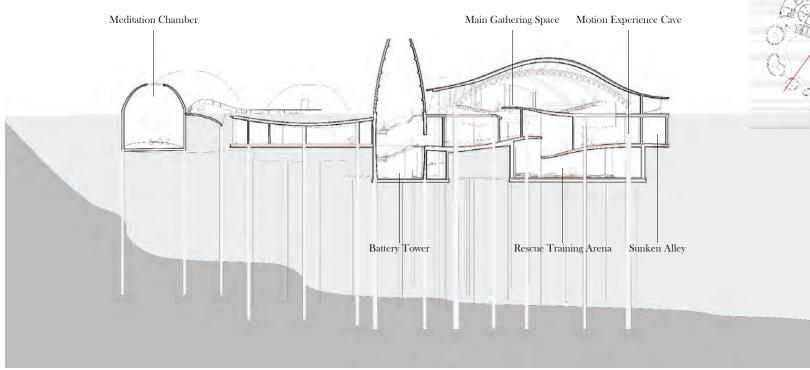


B1 Plan

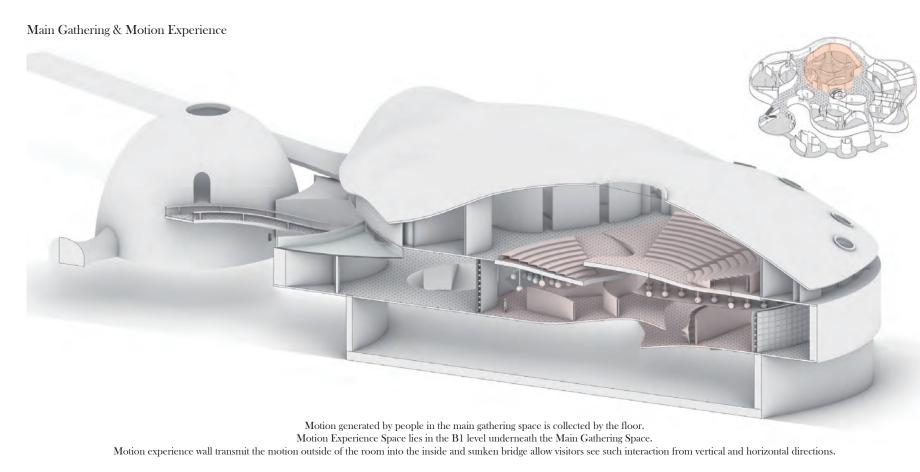
Motion Intensity and Epicenter

Simulating the seismic wave of earthquake, the program are arranged according to intensity of motion.

A-A' Section



A-A Section shows the main spaces through the central line of the Seismic Field. Also, the eye contacts are enabled by the cracks.



The Motion Experience Room serves as the main way of providing people a new way to think about earth and earthquakes. So the motion by people in the Main Gathering Space is visualized by towo ways into the below space. P wave and S wave are the two kinds of seismic waves, one transmits horizontally and the other transmits vertically. So in the Motion Experience Room, the motion of people is also shown in two different ways, in response to 2 types of seismic waves.

Motion generated by people in the main gathering space is collected by the floor, and Motion experience wall transmit the motion outside of the room into the inside and sunken bridge allow visitors see such interaction. The ceiling can also respond the the moving of people above, thus the people in both spaces can have communication through the way how seimic waves travel.








Motion Experience - Allowing visitors to experience the energy of movement through walls

Battery Tower - energy and circulation core of the island

Main Gathering Space - Collecting motion generated by people by the floor



A Center of Earthquake Memory and Looking Forward

The Data Center in the B2 floor provides a place for visitors who need further information of the earthquakes to find their needs. With AR technology, more details of major earthquakes and geological structures all over the planet can be shown on the globe. Those earthquakes causing great damage will be recorded and the B2 floor itself can be seen as amemorial hall.

With developing calculation power, the Data Center may also be used to predict the next catastrophic earthquake, and provide instructions to eliminate losses. The other parts of the B2 floor have similar functions, like Rescue Training and the Headquarter of civilian rescue teams.

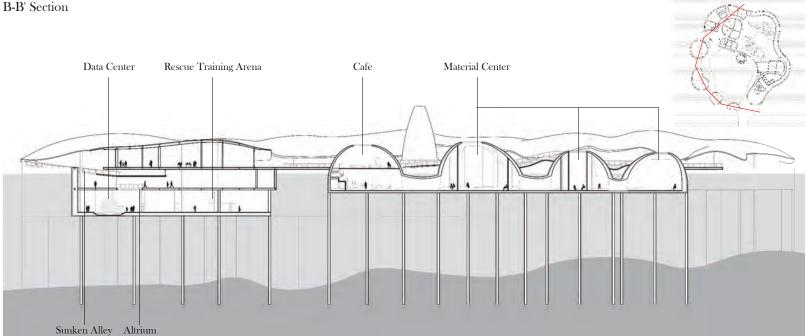


Aftermath the Earthquake


Seismic Field will correspond to the city's need during emergencies by providing electricity through battery tower.

The minor islands of the Seismic Field are the main reason why it can be called as an archipelago. They are built in different materialities, like stones, bricks, rammed earth and clay. Theese islands can also be scaleplates of the magnitude of earthquakes, or seisgraph, due to their fragility. The materialities are selected mainly because of showing the sequence of the earth's hardness and softness as an element and a kind of building material.

Aftermath of the earthquake asks the Seismic Field to serve as the rescue center and energy providing sources of the nearby community in New York City. Though some parts of it may collapse, the batteries in the Battery Tower can be taken of for use, letting the visitors to be bot providers and consumers of energy supplied by eir own.



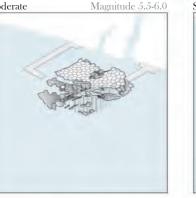
Materiality



Brick

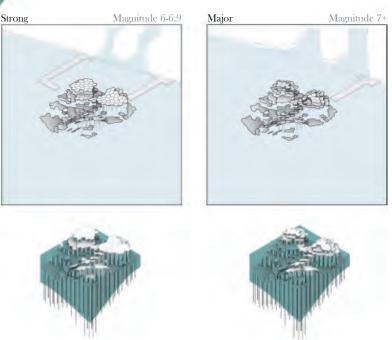
Mild ude 2.5-5.5 Moderate

Magnitude and Damage - "Little Island" as example













Clay



Rammed Earth

Drigina

The Earth Institute (LA)

Site of Berggruen Institute - Los Angles

A place of experimentation for eco-social issues in LA 2022



Co-operators: Haozhen Yang with Richard Sa

Instructor: Galia Solomonoff, Tung Dinh Nguyen

The new Earth Institute building on the hills of Los Angeles is an active campus that brings together multiple disciplines in one place. Taking advantage of the local environment and its proximity to downtown Los Angeles, this think tank is also a place of experimentation for scientists to research issues of air quality, wildfires, and drought in California.

This institution is a place for scientists and students to develop new technologies to capture CO2 emissions, reduce the use of fossil fuels in power generation, transportation and industrial processes. This is a place to develop change in every aspect of modern life from manufacturing, agriculture, and transportation. Discussions about change in every aspect of the economy would require multiple users from scientists, students, economists, and policy makers.

Our proposal introduces multiple circulation routes for these multiple users. As a place of experimentation spaces are flexible and programs overlap both visually and spatially.



Interior Perspective - Main Institute

Main Institute, as the entrance of the Think Tank, introduces different kinds of users to different paths. People may stay on the first floor and go to the lobby and service area, go down into the ground floor greenhouse or go up to either the second floor of the greenhouse, or the service area including cafeteria and meeting rooms. Visitors, scholars and CU person may have abundant ways of communication here.

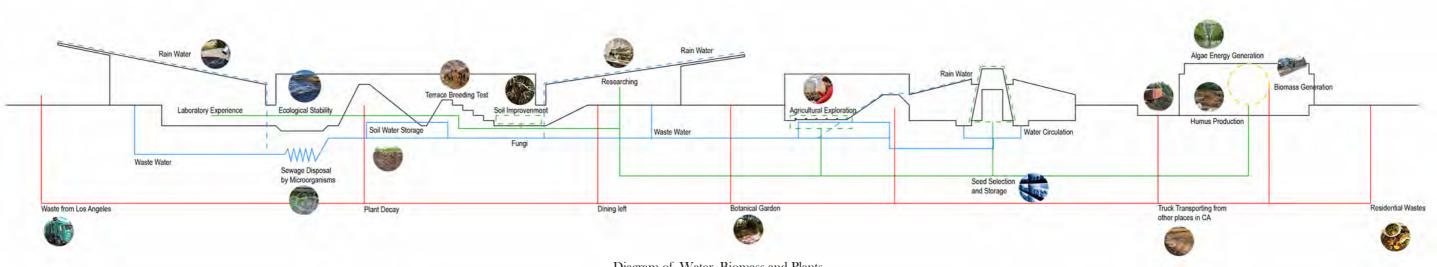



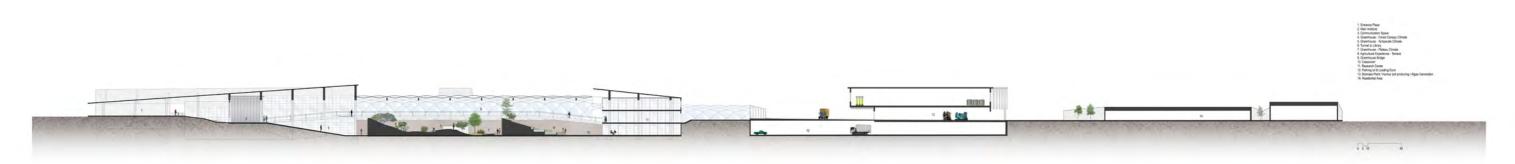
Diagram of Water, Biomass and Plants

The whole think tank creates circulations of water, plants and biomass. The slope roofs of the Main Institute and the Research Center collect rain water, the fillings and landscape areas in the greenhouses and library store them. Also, a mimic of wetland do the job of drainage disposal. Biomasses are either transported from outside (LA and nearby CA zones), or from the dead plants produced by the greenhouse and laboratories, and they are made into fuels or humus soil for the improvement of LA urban agriculture. Algae energy production add to the cylce in producing glucose to speed up te fermentation of biomass, and the seeds collected, stored by the seed bank can be used for agriculrutal cultivation and eco-revitalization.



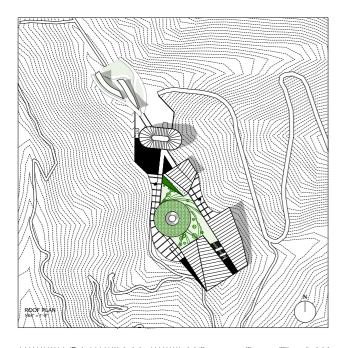
Biomasses are also brought from other places in CA, including agricultural and urban wastes. They come from Kern County and Chino, so that the transportation of biomass do not cost too much energy.

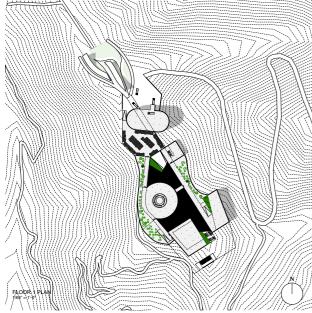
People and vehicles are arranged in differnt routes in the think tank to minimize conflict between academic, visiting and production functions. Also, two levels of each circulation are divided, leading people and vehicles to a more regulated way of using this think tank park. Cars driven by the scholars and transportation trucks for biomass are divided, while visitors and researchers are led to different paths to make a communication mode of only eye contact, but no physical influence.



Longitudal Section South - North

The South - North axis of the think tank park conbines the zones of researcing, visiting, energy production and residence together. from public to private, and also shows the spacial sequence of two levels of landscape - the outdoor and the indoor. People may feel that they are inside of the greenhouse, but they can go within the manmade landscapes, or people may stay outside in the filling landscapes, but they are actually in a courtyard surrounded by buildings.







Plans

The plans show the main circulation loop and the secondary routes in the think tank park.



Exterior View - Filling Landscape

The filling landscape used the soil cut by the buildings around, creating a courtyard botanical garden, and a public area. Also, it can be used as shortcuts between the buildings in western and eastern side to narrow the gap created by the loop. Below it, there is also a tunnel.




Exterior View - Entrance Stair

The entrance stair is from the plaza to the courtyard, and also the conference hall. Below it is the administrative office of the whole think tank park.



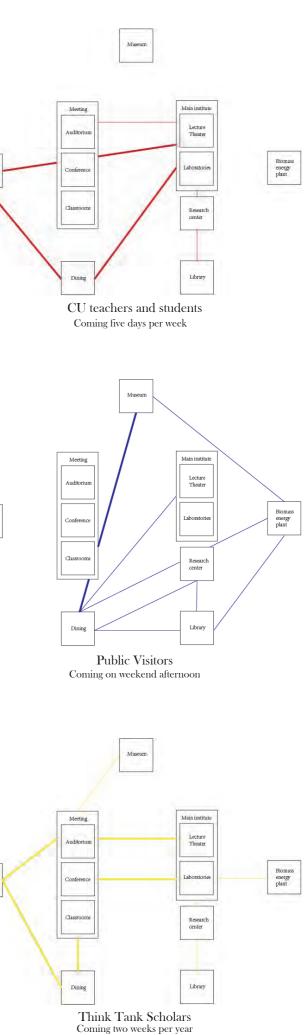
Transverse Section West - East 1

This section cuts through the walkway, the conference hall, the landscape area, the main institute, the laboratory and the outdoor stairs from west two east. The most public zones are arranged together to minimize the transportation distance of scholars, visitors and CU persons. This is the most dense place of buildings.

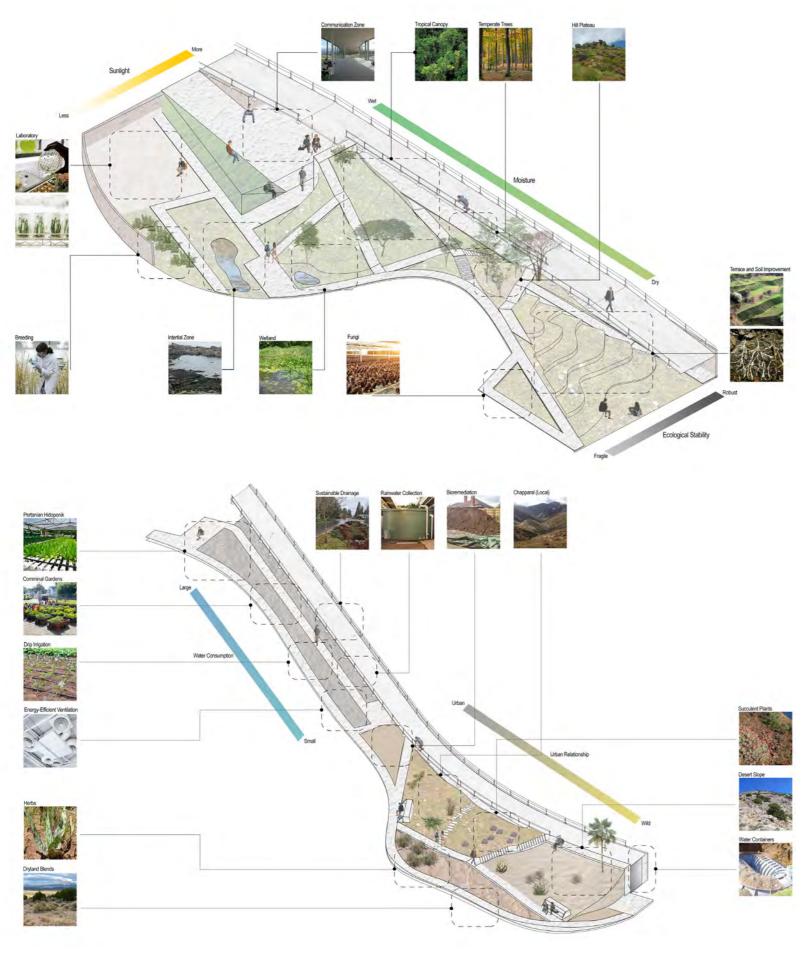


Transverse Section West - East 2

This section cuts through the west greenhouse (dry), the library, the seed bank, the linking tunnel, the east greenhouse (wet) and the entrance slope of the research center. This section shows the more academic places in the think tank, and it's way of solving eco - social issues of LA. the circulation of plants, biomass and water can also be seen is this section, showing thewill of making it a net-zero think tank.

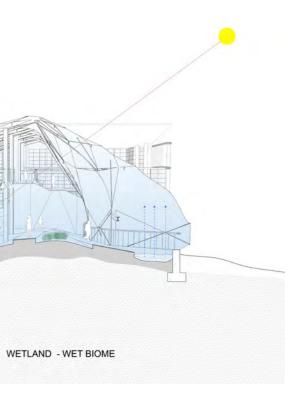


Apartment



Microclimates and Functions in Greenhouses

Different microclimates and functions are arranged according to wet and dry in the eastern and western part of the greenhouses. In eastern greenhouse, sunlight, moisture and ecology stability are also taken into consideration to figure out the layout of the greenhouse. Experiments, ecosystem preservation and agricultural teaching zones are arranged. In western greenhouse, local climate are located between urban agricultural testing field and the "desert", making efforts to ensure that the solutions given by the think tank are affirmative.



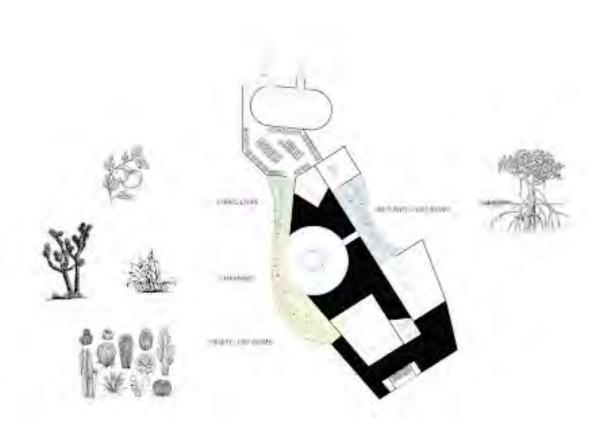







Interior View - Library and Seed Bank

The library and the seed bank are located in the center part of the think tank. They are not only the center of material circulation, but also a seeds of plants in danger and seeds selected by researchers that are suitable for future urban agriculture.




Climate Sectors



Pysical model of the east greenhouse and the research center is made to show the interior landscape, ciculation routes, indoor - outdoor relationship and the ETFE roof material of the greenhouse. The inflation of ETFE pillows can be controlled according to daylight, and air flow inside of the buildings can thus be controlled. The site model shows the shapes of the buildings and their relationship with the mountain ridge landscape.

Interior View - Greenhouse (East) and Visitor Path

The greenhouses are divided by two layers of circulation paths, one for the researchers and one for the visitors. Visitors can look down from the bridge, knowing the work of scholars and CU person, without interfering them. Also, the bridge helps control the sunlight intake together with the ETFE roof material.



Updated May 2022

US: +1 646 255 9314 hy2715@columbia.edu CN: +86 177 2139 3647 shsindax76@163.com