

CONNECTIONS: SMALL & LARGE

ANTHEA VILORIA M.S. ADVANCED ARCHITECTURAL DESIGN COLUMBIA UNIVERSITY GSAPP

TABLE OF CONTENTS

PAGE 4 : LACTATION PODS

PAGE 24 : BLOB Virtual Architecture | Nitzan Bartov

PAGE 28 : ECOPONICS Adv V | FutureCurrent | Vanessa Keith


PAGE 58 : FLOOD MITIGATION X-Information Modeling | Luc Wilson & Snoweia Zhang

PAGE 64 : FOOD TERMINAL Adv VI | The Tour | Gary Bates

PAGE 90 : DREAMSCAPES Techniques of the Ultrareal | Joseph Brennan & Phillip Crupi


Lactation Pods Axonometric

Adv VII | Feminist Technoscience | Ani Liu



ADV VII: FEMINIST TECHNOSCIENCE CRITIC: ANI LIU PARTNER: MARIE CHRISTINE DIMITRI





Lactation Pods

The **lactation pods** redefine the traditional, sterilized, and hospitalized existing typologies.

These pods incorporate a curvilinear and organic design, promoting inclusivity and genderless spaces for lactation. The goal is to provide intimate and non-institutionalized environments.

The design and project establish various typologies that are separated through three different family groups: the **workplace pod**, **the outdoor public pod**, **and the indoor public pod**.

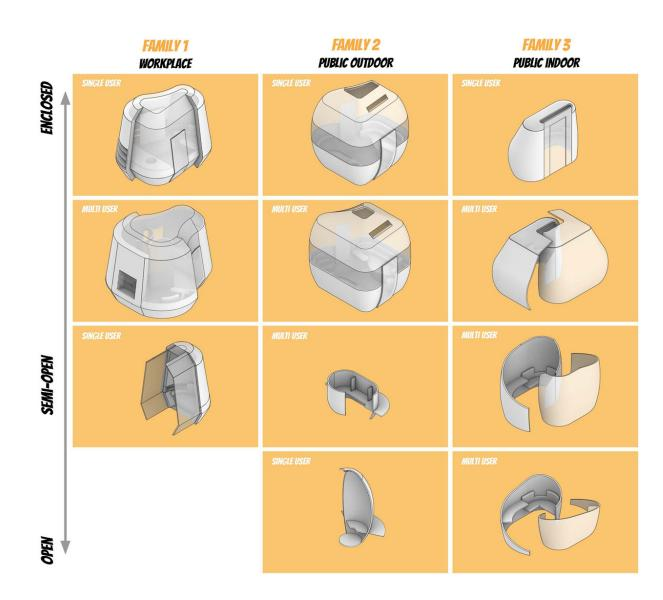
The typologies range from **enclosed**, **to semi-open**, **to open**, catering to **single and multi-user situations**.

These lactation accommodations are designed with a spectrum of typologies, amenities, levels of privacy and different lactating "methods".

The idea is to cater for a variety of preferences. Some pods entourage pumping, and others would encourage breastfeeding. Nonetheless the spaces allow individuals to choose their own lactating methods.





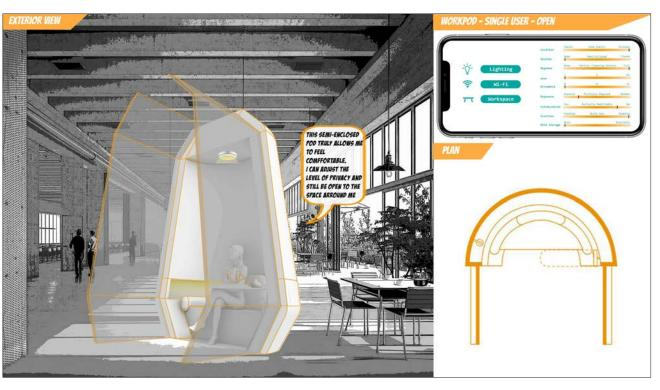


WORKPLACE POD










Left Top: workplace pod plans; Left Bottom: enclosed/single user pod Right Top: enclosed/multi user pod; Right Bottom: open/single user pod



WORKPOD - SINGLE USER - ENCLOSED

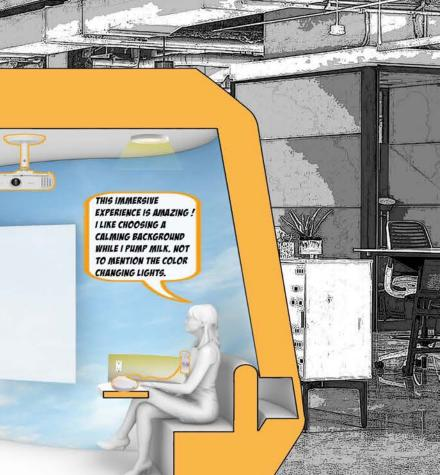


ne.

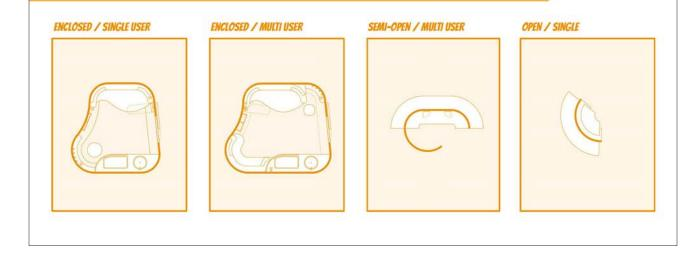
-




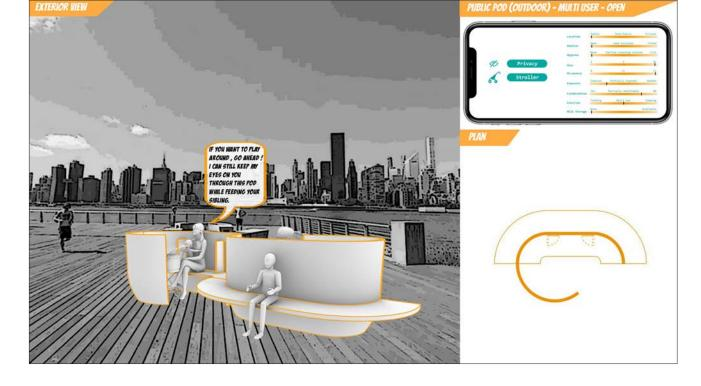


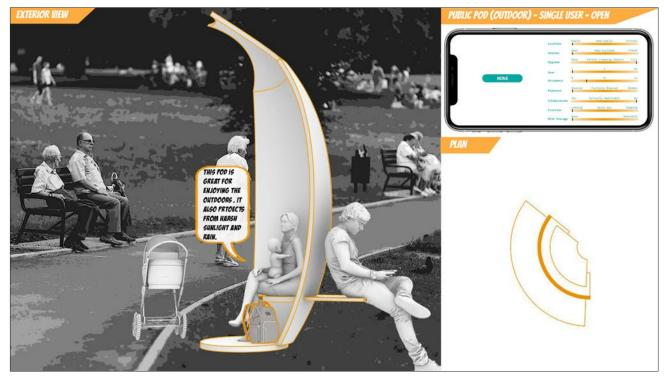


OUTDOOR PUBLIC POD








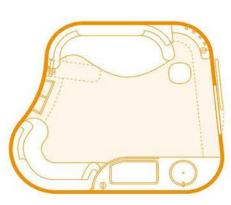


Left Top: outdoor public pod plans; Left Bottom: enclosed/single user pod Right Top: open/multi user pod; Right Bottom: open/single user pod



Full spread: outdoor public enclosed/multi user pod

PUBLIC POD (OUTDOOR) - MULTI USER - ENCLOSED





1 er.

7.2.

51 St Downtown Station

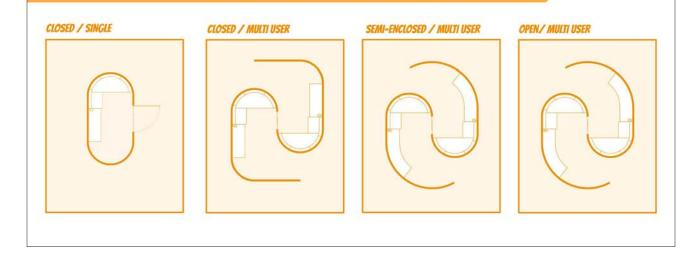
1.11 Ser. an





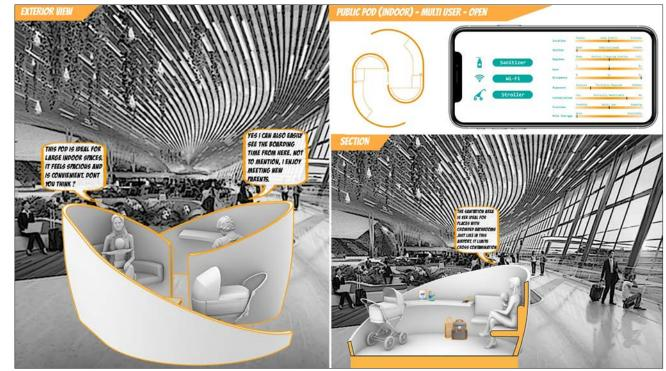


INDOOR PUBLIC POD









Left Top: indoor public pod plans; Left Bottom: enclosed/single user pod Right Top: enclosed/multi user pod; Right Bottom: open/multi user pod




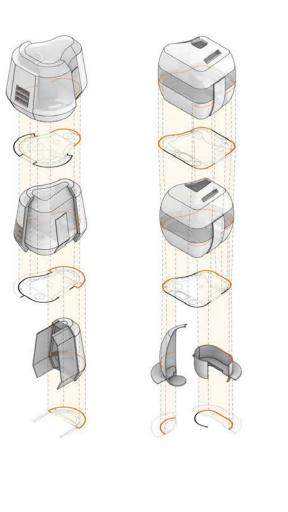
11

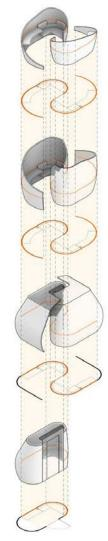
Full spread: indoor public semi-open/multi user pod

PUBLIC POD (INDOOR) - MULTI USER - SEMI-OPEN




















Right: still from the Blob animation


The **Blob** was inspired by the COVID-19 pandemic and how we are affected by a virus unseen.

This project seeks to make **intersectionality** visible by using **attraction** and **change in color** to highlight the overlap between two things, whether that be objects in a field or the landscape itself.









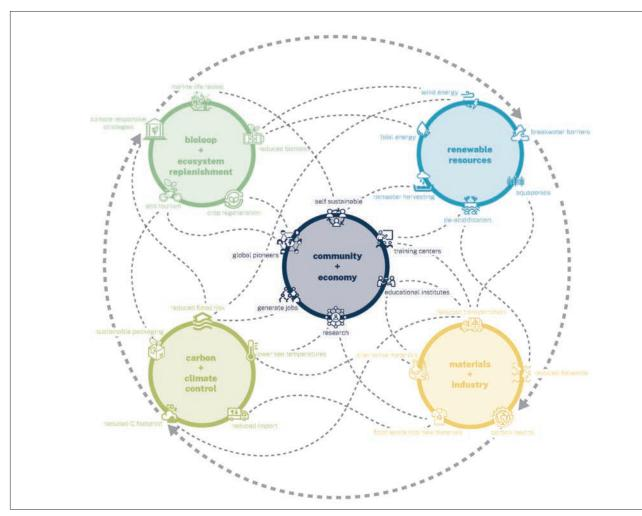


Ecoponics

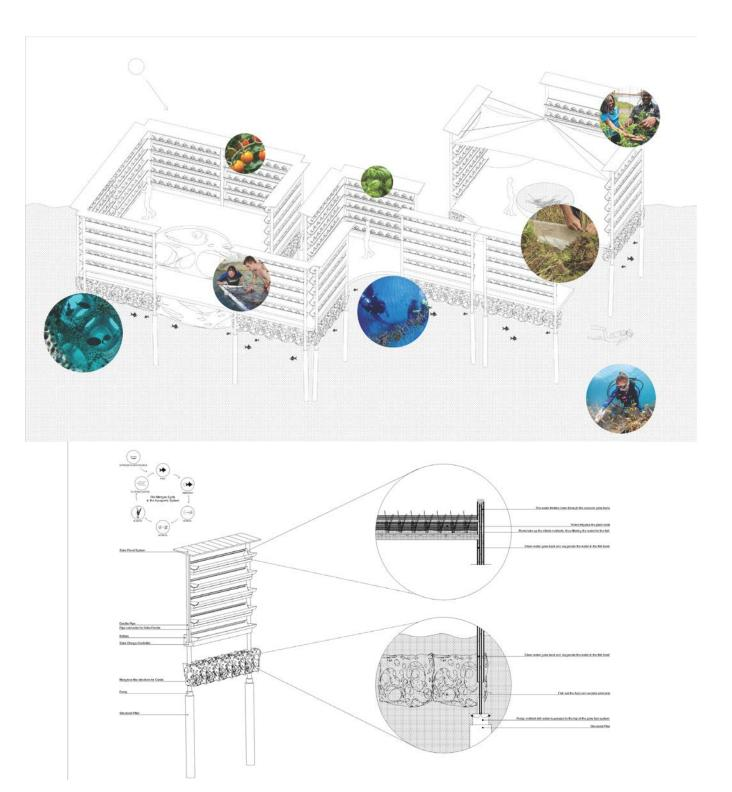
Ecoponics seeks to solve projected climate issues that Jamaica's East End will face by 2100. It seeks to bridge tourism and local environmental education together.


The project began with the creation of a new self-sufficient **climate device** that uses **aquaponics** to clean the water, improve fish population, and provide jobs through agriculture.


These ideas of facilitating community growth through sustainable means was carried out through the project's three building sites of an **ecolodge**, **crocodile visitor center**, **and oceanographic research center**.



Bottom: closed loop diagram; Right: climate device system and detail













Fulls spread: aquaponics climate device animation stills Video URL: <u>https://youtu.be/4D4ZzQn1EJ8</u>







Left Top: water cleaning; Left Bottom: artificial coral environment Right Top: nutrient distribution; Right Bottom: solar powered






Ammonia (NH4) and Water are pumped up through Pipes

Solar Power is used to Power the System Clean Water (H2O) is Returned to the Environment







Full spread: configuration and material matrix

16x



research point + diving / training platform



agro-research point + diving + training platform



diving + farm + harvest + research + waste + training



diving + farming platform + + harvest + waste + training

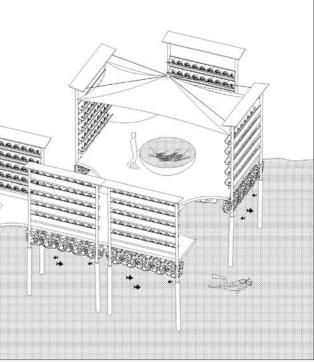


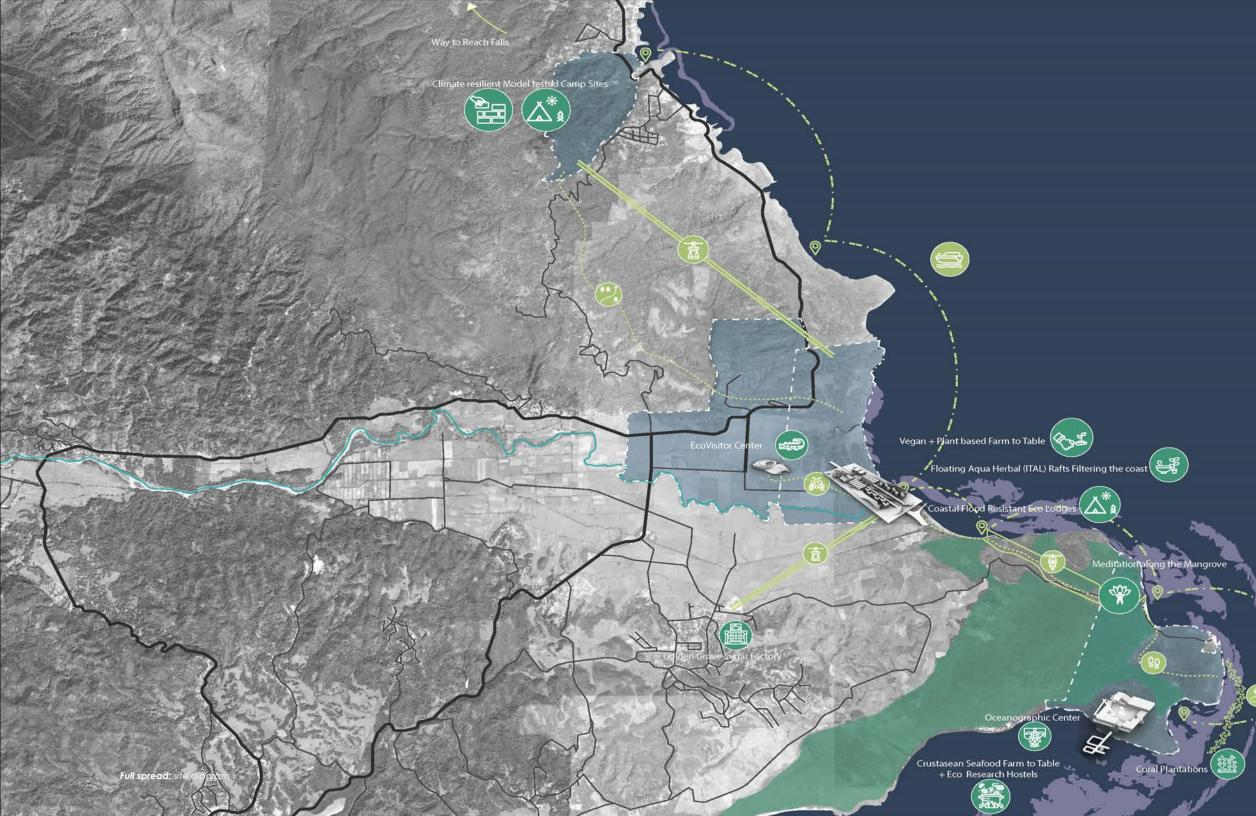
research + diving + farming panels + training center





Left Top: system and energy diagram Right Top: full configuration axon; Right Bottom: chunk model section







Mangroves

Coral

FMJ Estates

Roads

.



Resilient Infrastructure Testing



Breakthrough Museum



Herbal ITAL Healing



Yoga and Relaxation



Coral Exploration + Farming



Waste Recycle + Material Production + Volunteering



Self Relient Farming + Harvesting + Waste Recycle



Traditional Cooking (from scratch) + Cultural Activities



Natural Exploration + Mangrove Conservation

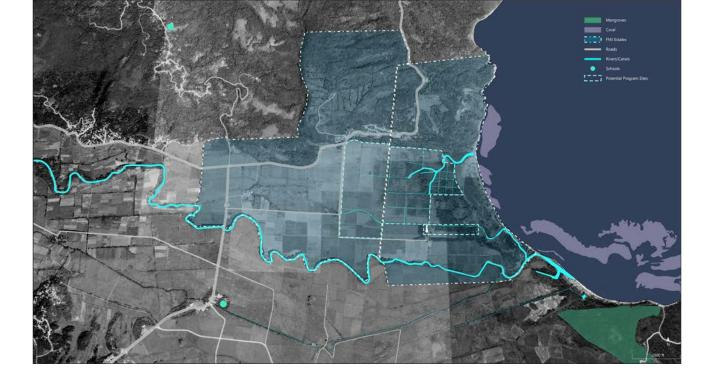


-



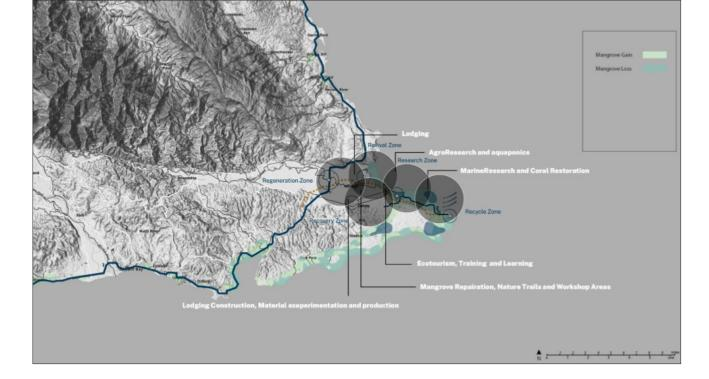


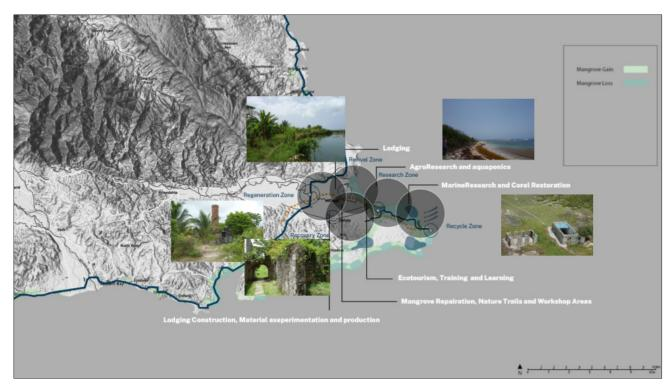
1 m



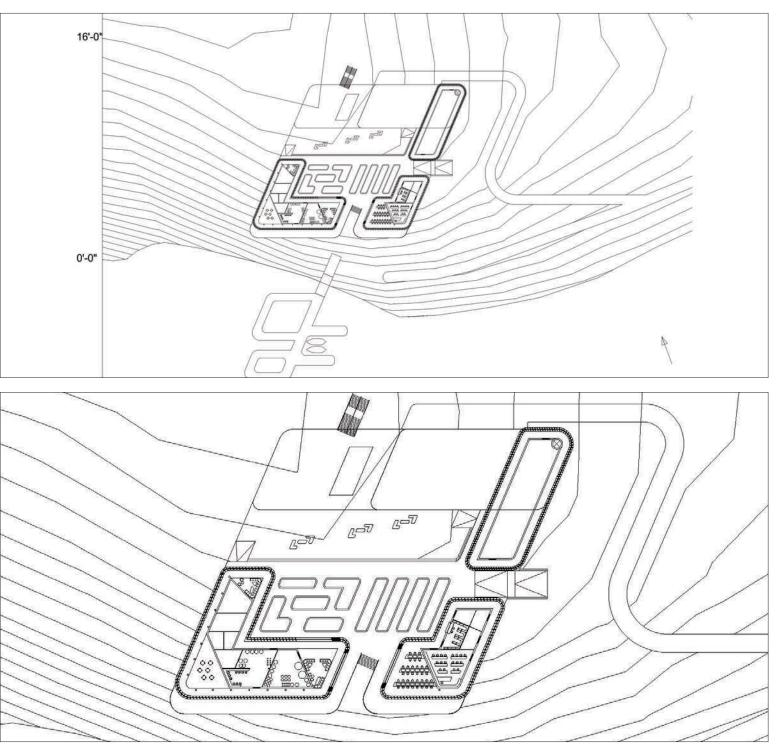


Left Top: visitor center and eco-lodge site; Left Bottom: oceanographic center site; Right Top: zone diagram; Right Bottom: site images

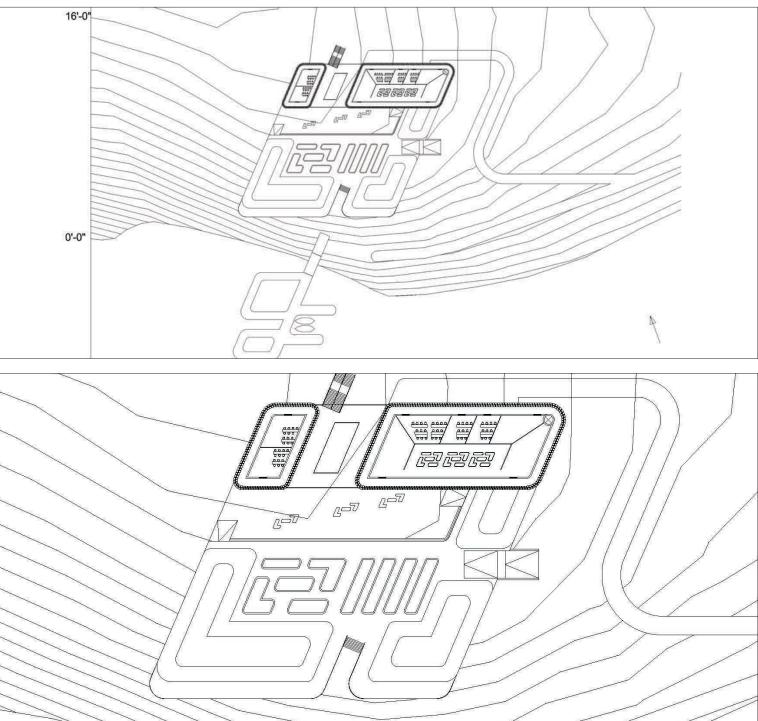


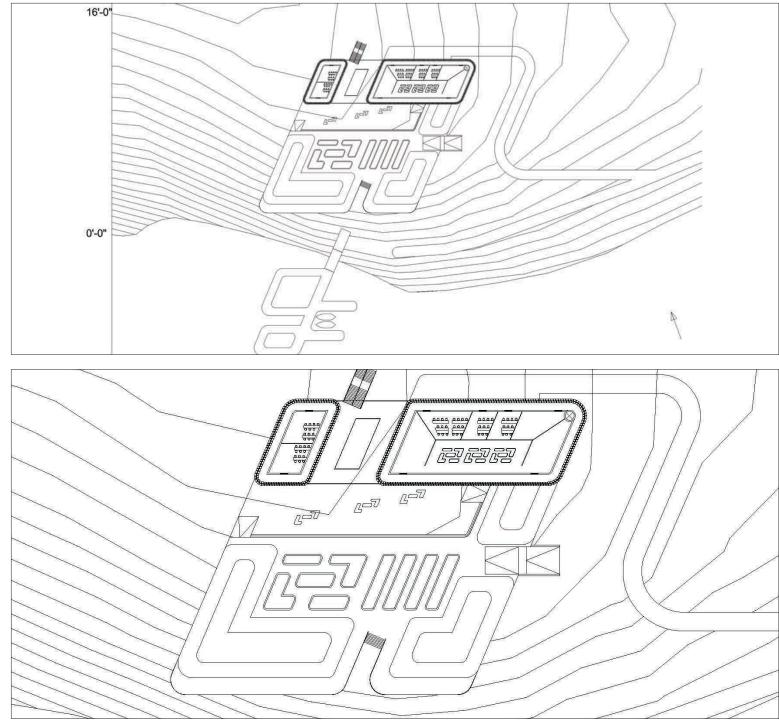






Left: lower level plan; Right: upper level plan










Left Top: entry perspective; Left Bottom: coral research pools; Right Top: wetlab sinks; Right Bottom: marine life research pools














Closed Louvers




Open Louvers (semi-enclosed)



Open Louvers






Full spread: oceanographic research center entry appraoch





X-INFORMATION MODELING CRITIC: LUC WILSON, SNOWERIA ZHANG

Right: iteration of flood mitigation design space



FLOOD MITIGATION

Rise in sea level has highlighted vulnerability to flooding for communities located by the coast.

How can the the areas of **habitable space** and **quality of life** be protected and maintained during flood events?

The diversion of flooding through the increase in open space, implementation of trees and rearrangement of buildings would increase overall protection for residents while adding to the area's quality of life.

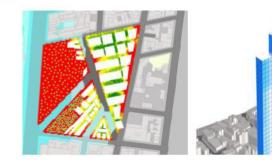
The Flood Mitigation project measures the potential to grow vegetation through the amount of daylighting to open spaces, the effectiveness of trees as a natural barrier through the percentage of trees to land, and the most unobstructed views according to the rearrangement of the buildings to find the best flood mitigation model that both protects and provides comfort residents.

Inpu



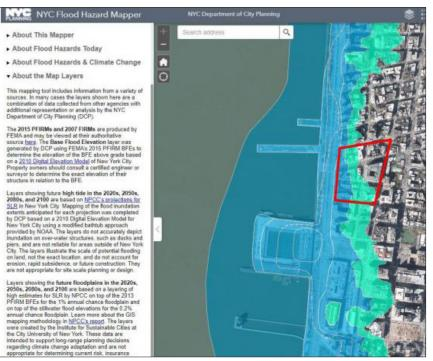
	# of options	Description of the options
nputs	# of options	Description of the options Original Grid, Diagonal, Radial
nputs rid Types		
nputs rid Types ensity Locations	3	Original Grid, Diagonal, Radial Safest Corner, Center of Safe Zone,
Inputs Grid Types Density Locations Density Distribution of 3 Elevated Building Types Amount of Walking Time Over from Water	3	Original Grid, Diagonal, Radial Safest Corner, Center of Safe Zone, Away from Coast

Metrics




Metric	Unit
Potential of Open Space to Grow Trees	% of sunlight
Unobstructed View	
Flood Protection by Trees in Open Space	% of Trees to Total Area

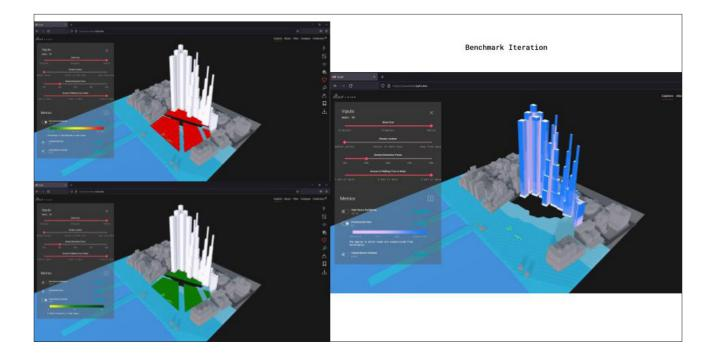


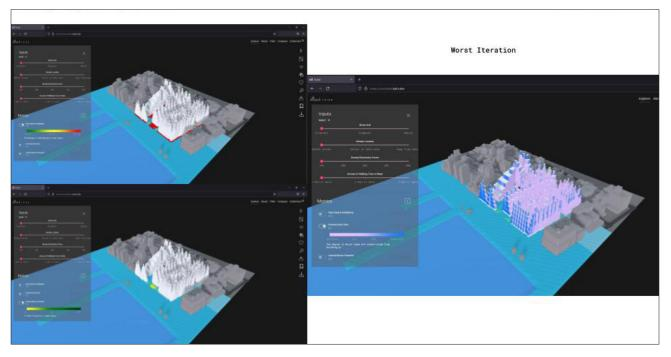


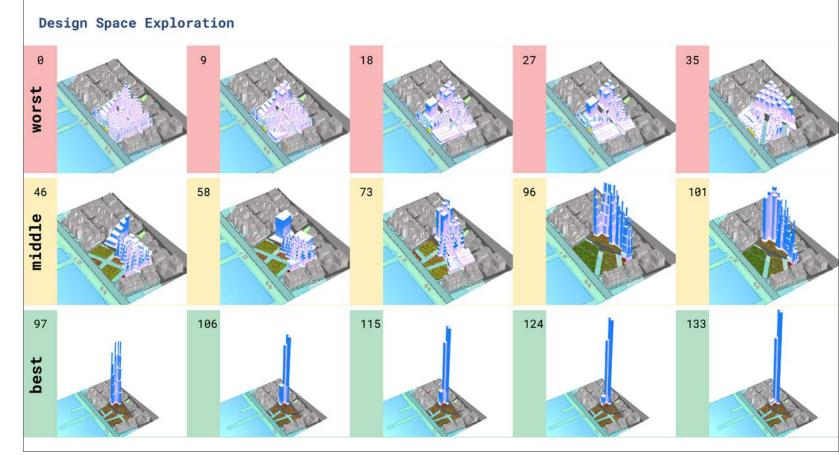
Bottom: site information in west village; Right: inputs and metrics



0%-100% Natural Barrier Potential







Left Top: benchmark iteration; Left Bottom: worst iteration Right Top: design space: best, middle and worst iterations



FOOD TERMINAL

According to the USDA, a **food hub** is a center that collects food from local and regional farmers and food producers. They packages, market, and distribute the goods to customers such as supermarkets and restaurants.

A **food bank** also collects, stores, and distributes food, but does so as a non-profit organization. This gives access to those who are food insecure.

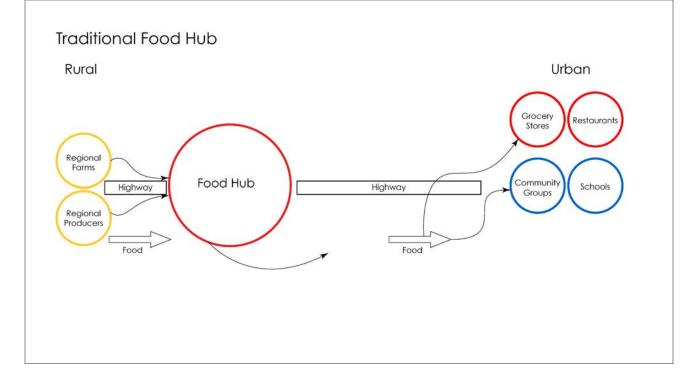
In the **Coachella Valley**, 50% of the population is made up of **migrant workers** who tend to the agriculture. Although these people work for food, they are the main users of food banks and food pantries in the area.

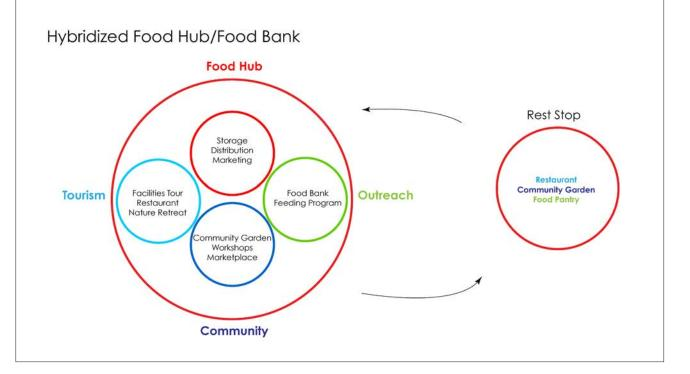
If the model of the food bank was hybridzied with the food hub, and if all this food could travel from farms south of Salton Sea into the Coachella Valley by railway, **could this create a space where locals and tourists alike are bridged togther by a space of food and movement?**

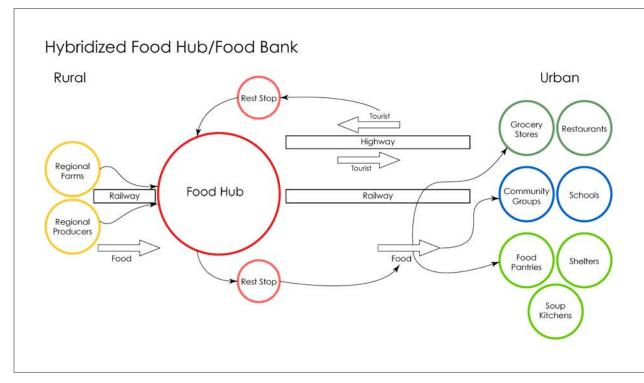


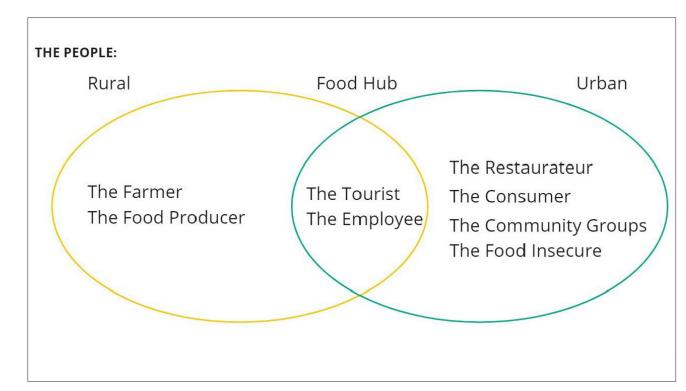


Bottom: kinne week photos: agriculture in SoCal; Right: site model enlarged

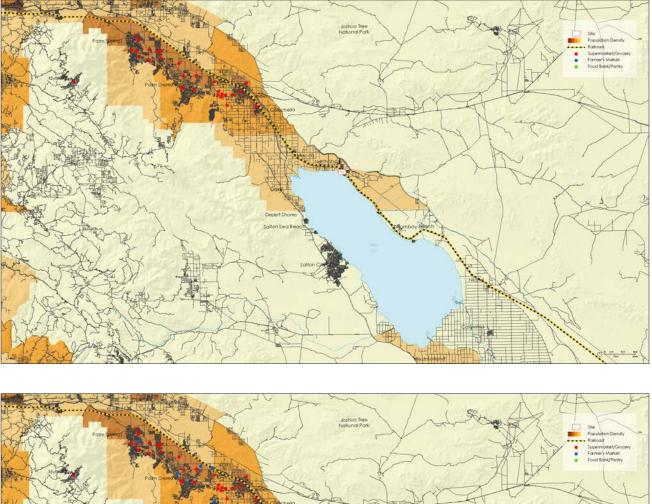


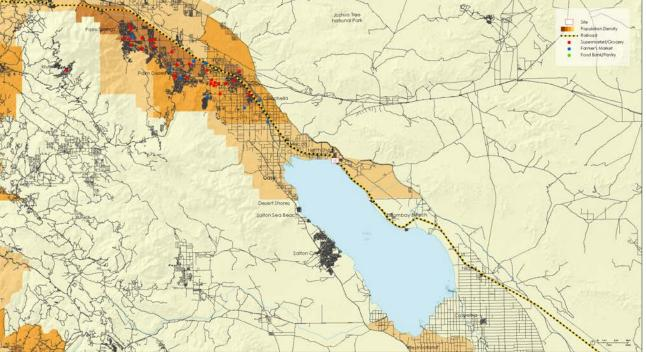




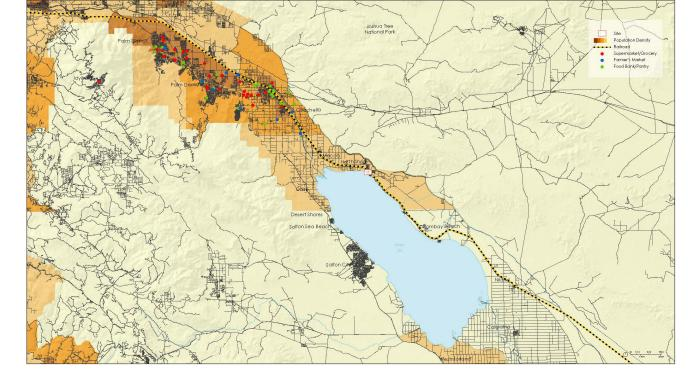


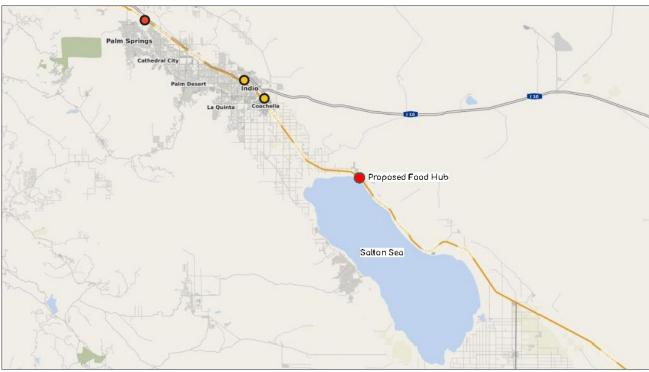
Left Top: traditional food hub model; Left Bottom: proposed hybridized inclusive food hub model Right Top: program diagram; Right Bottom: user diagram

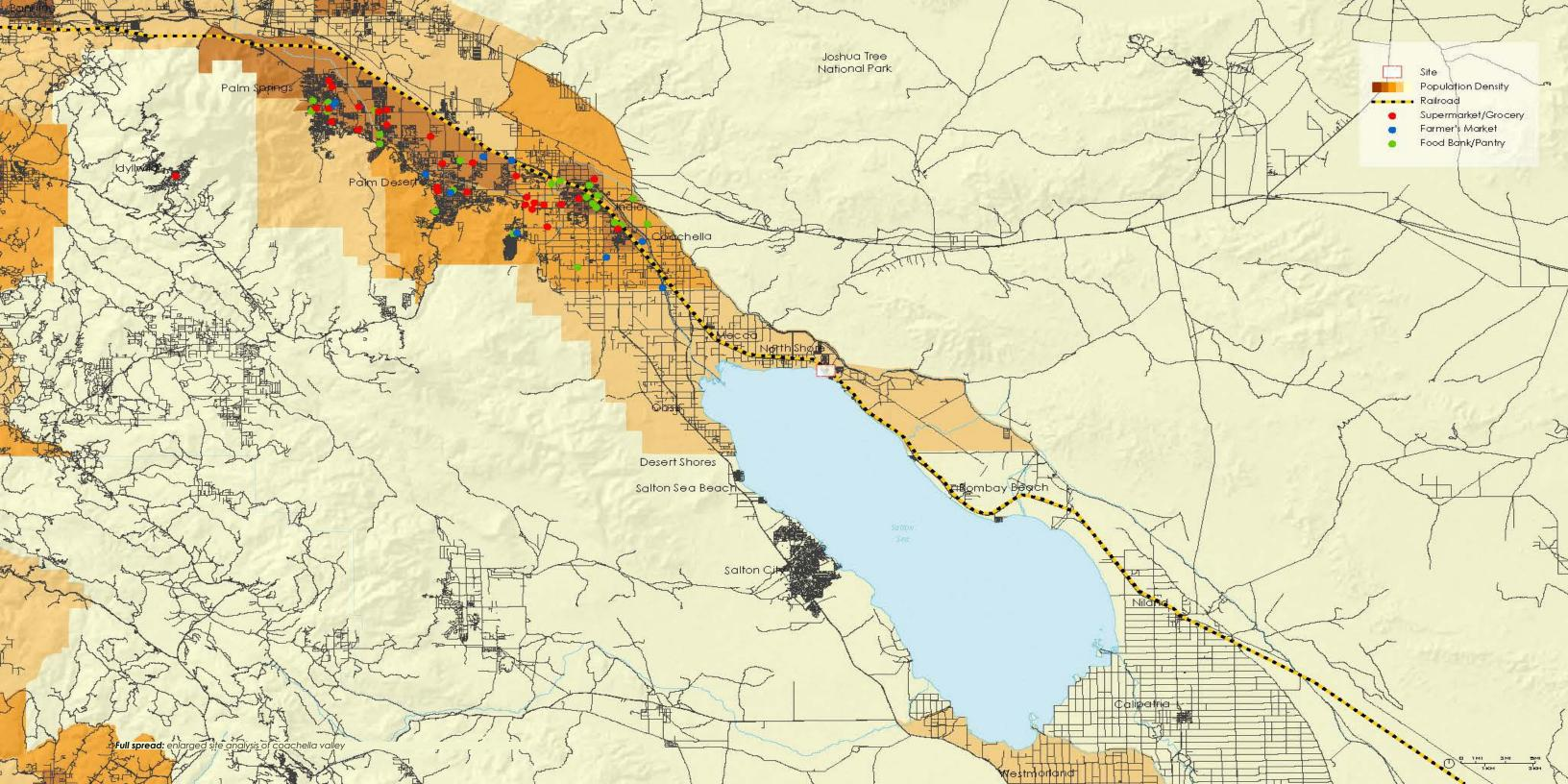




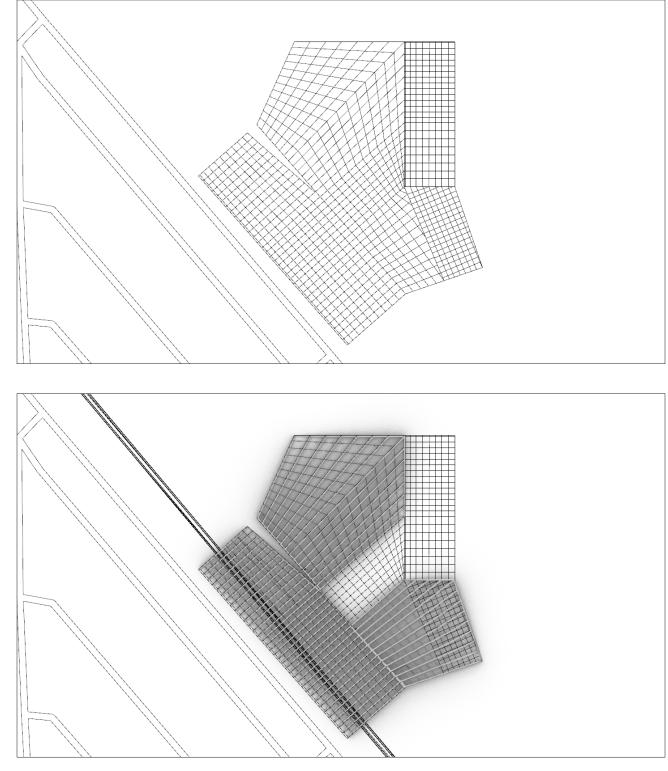
Left Top: site analysis: supermarkets; Left Bottom: site analysis: farmer's markets Right Top: site analysis: food pantries; Right Bottom: new train stops and proposed site stop

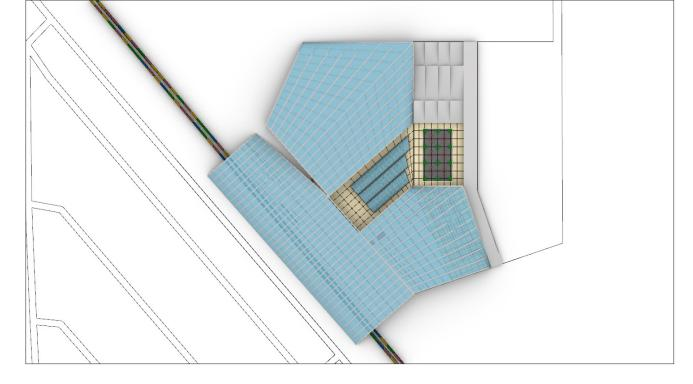


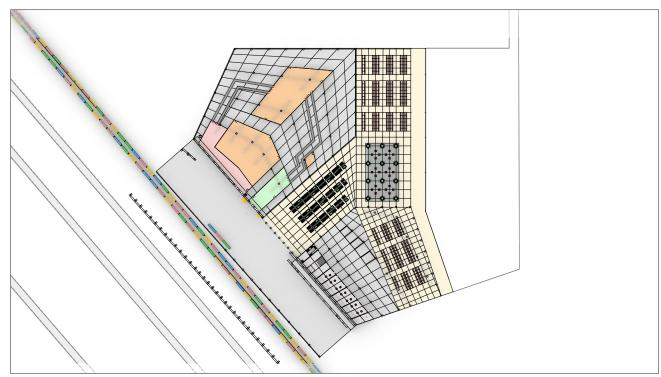




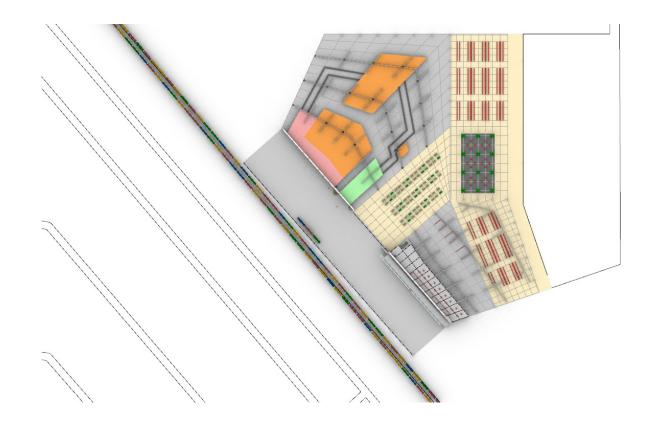












Left Top: grid plan; Left Bottom: structure plan Right Top: roof plan; Right Bottom: floor plan




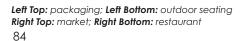

























Full spread: aerial perspective






TECHNIQUES OF THE ULTRAREAL CRITIC: JOSEPH BRENNAN, PHILLIP CRUPI PARTNERS: AAHANA BANKER, FRANCESCA DOU, OMAR DREEQ

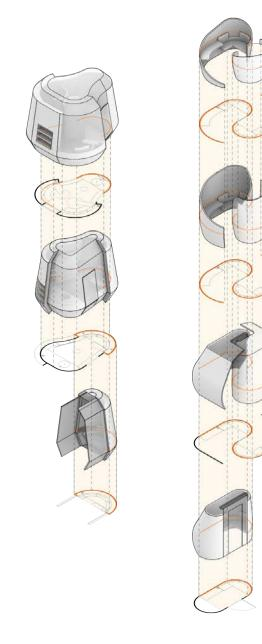


Dreamscapes

Dreamscapes is a creation of spaces inspired by classic forms and the warmth of the desert.







CONNECTIONS: SMALL & LARGE

ANTHEA VILORIA M.S. ADVANCED ARCHITECTURAL DESIGN COLUMBIA UNIVERSITY GSAPP