Anai Perez
GSAPP 2020

Anai Perez Manrique

Columbia University, GSAPP M.S. in Architecture and Urban Design

ap3888@columbia.edu 347-207-2236

CONTENTS

01 | ReciproCITY

SPRING 2020

"Lessons from Peacock Park, a new Model of Cooperative Habitation"

02

FALL2019

Green it, Clean it!

"Revitalization of IBM-Tech city through a phytoremediation process"

03

SUMMER 2019

The Hackensack River waterfront

"A new equitable Transport Orientated neighborhood"

04

SPRING 2020

Colfax and the Calhou Plantation

"Perseverance over Politics and Plantation"

05

FALL 2019

Ghosts in the Shell

Urban Derive

"Finding interest in the everyday"

06

Jersey city, New Jersey

SUMMER 2019



01

SPRING 2020

URBAN DESIGN STUDIO III
WATER URBANISM STUDIO:THE GREAT RIFT VALLEY

ReciproCITY

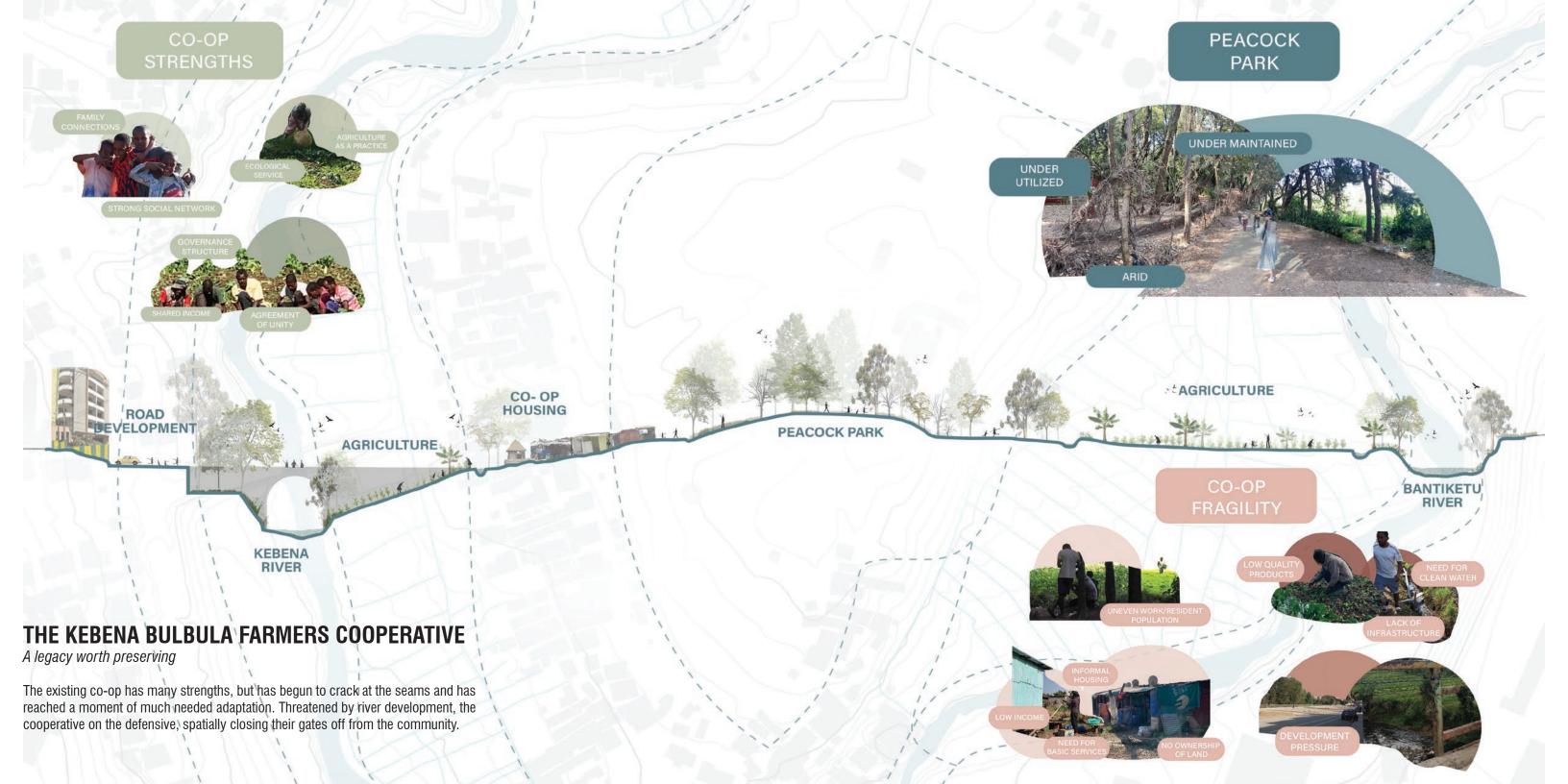
"Lessons from Peacock Park, a new Model of Cooperative Habitation"

Peacock Park, Addis Ababa, Ethiopia

Instructor: Kate Orff, Geeta Mehta, Dilip Da Cunha, Fitse Gelaye Team: Mary Allen, Nikita, Moneerah AlAjaji

Our project proposes learning from this site, the redevelopment of Addis Ababa's rivers should not be that of a large scale infrastructural project such as the proposed Beautifying Shegar, but rather through a smaller more localized system. Addis has the potential to achieve its goal of becoming a "world class city" not through imported models, but by learning from the legacy of what currently exists.

The Cooperative is a multigenerational group that has lived here for the past 50 years. This site, Peacock Park, is defined by its relationship between two rivers, which allows the co- op to actively work the land, producing agriculture in a symbiotic system with the ever changing river.



MOMENT OF MOBILIZATION

Relationships of Reciprocity

ROAD DEVELOPMENT

PEACOCK PARK

AGRICULTURE

BULBULA RIVER

We propose to learn from the strengths of the existing co-op model in Peacock Park by designing a new system of habitation that includes the river, plants and animals, as well as people as actors in this system.

A modified cooperative can act as a unit of change, with its actors engaged in symbiotic relationships that leads to new structures of land management in Addis Ababa.



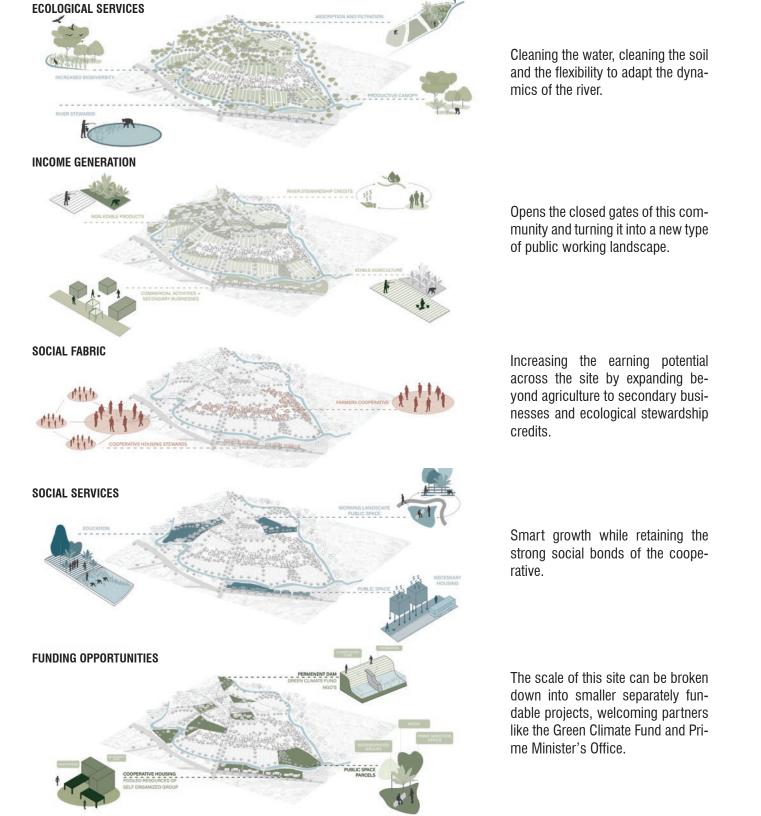
EXISTING FARMERS COOPERATIVE CO-OP DEMANDS → \$ COMPENSATION INFRASTRUCTURE OWNERSHIP LONG TERM CARETAKERS SMALL SCALE CO- BENEFICIAL PARTNERSHIP EDUCATION OF COOPERATIVES **GOVERNMENT DEMANDS** PROPOSED COOPERATIVE





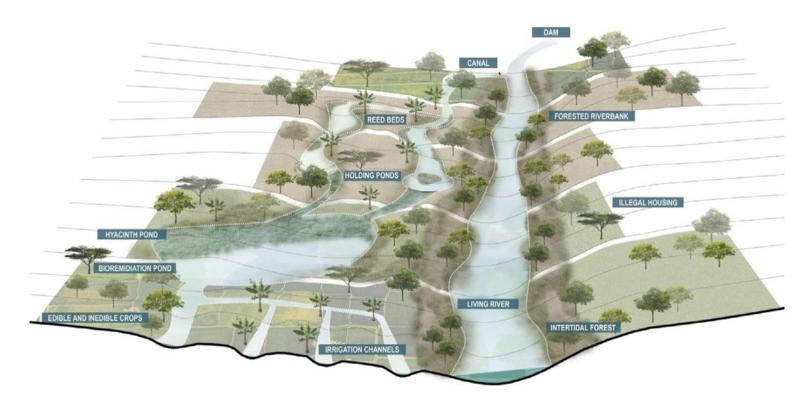
EXISTING SITE



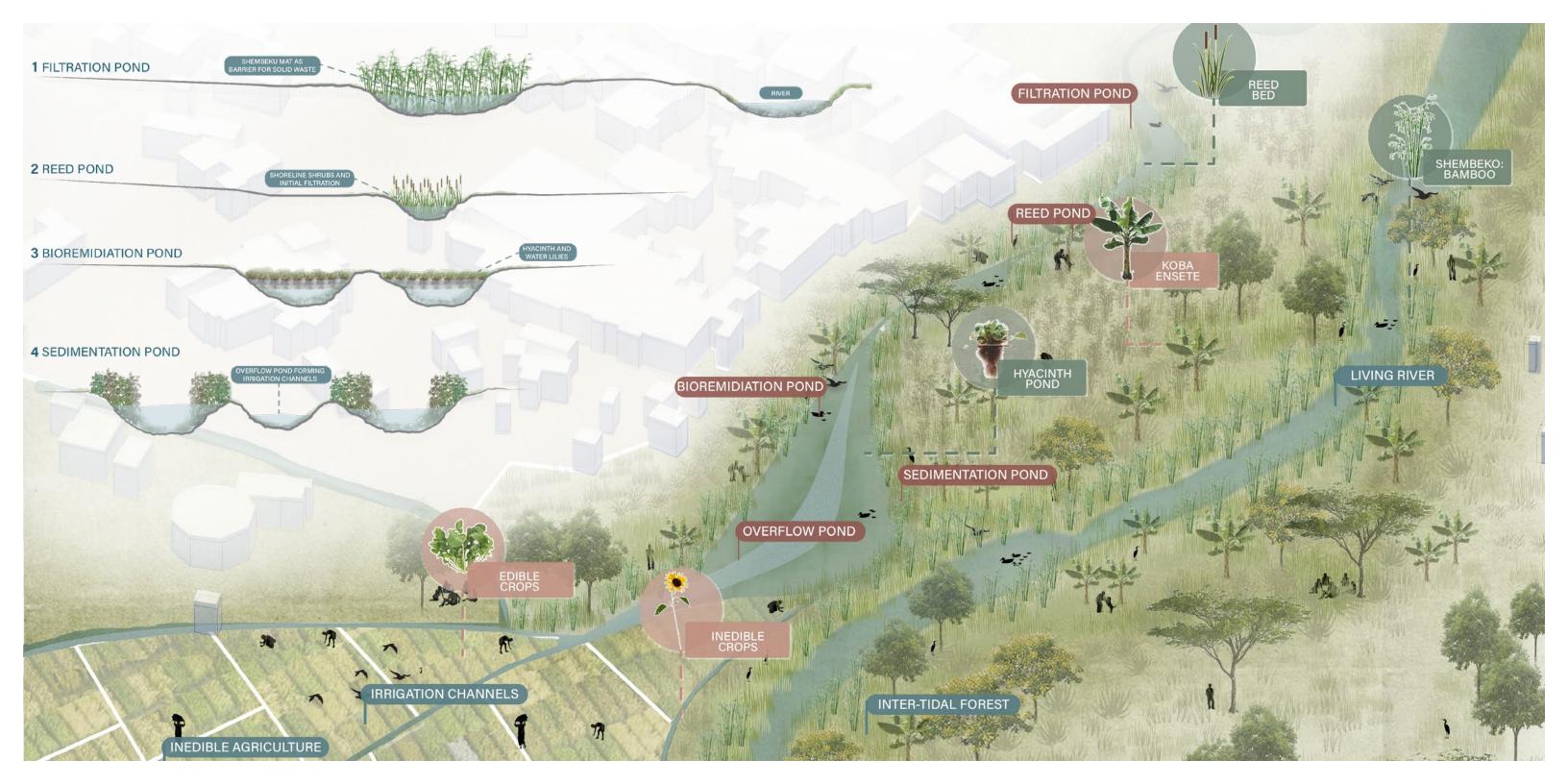




THE LIVING RIVER Absorption and Interaction



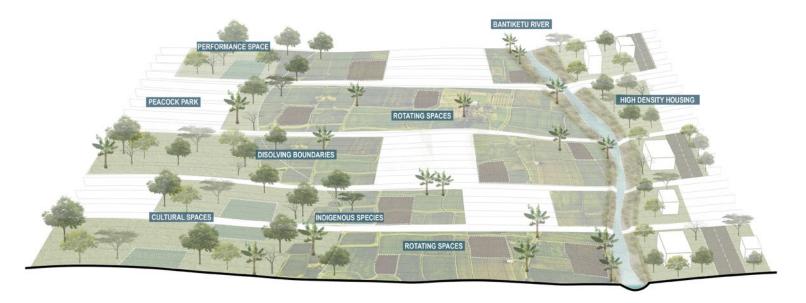
Stewardship of the river and the land will be a priority of the cooperative. By attracting small investment opportunities, the cooperative has the ability to increase the potential of cleaning the river by the introduction of a gradient of plantings, while creating harvestable products.



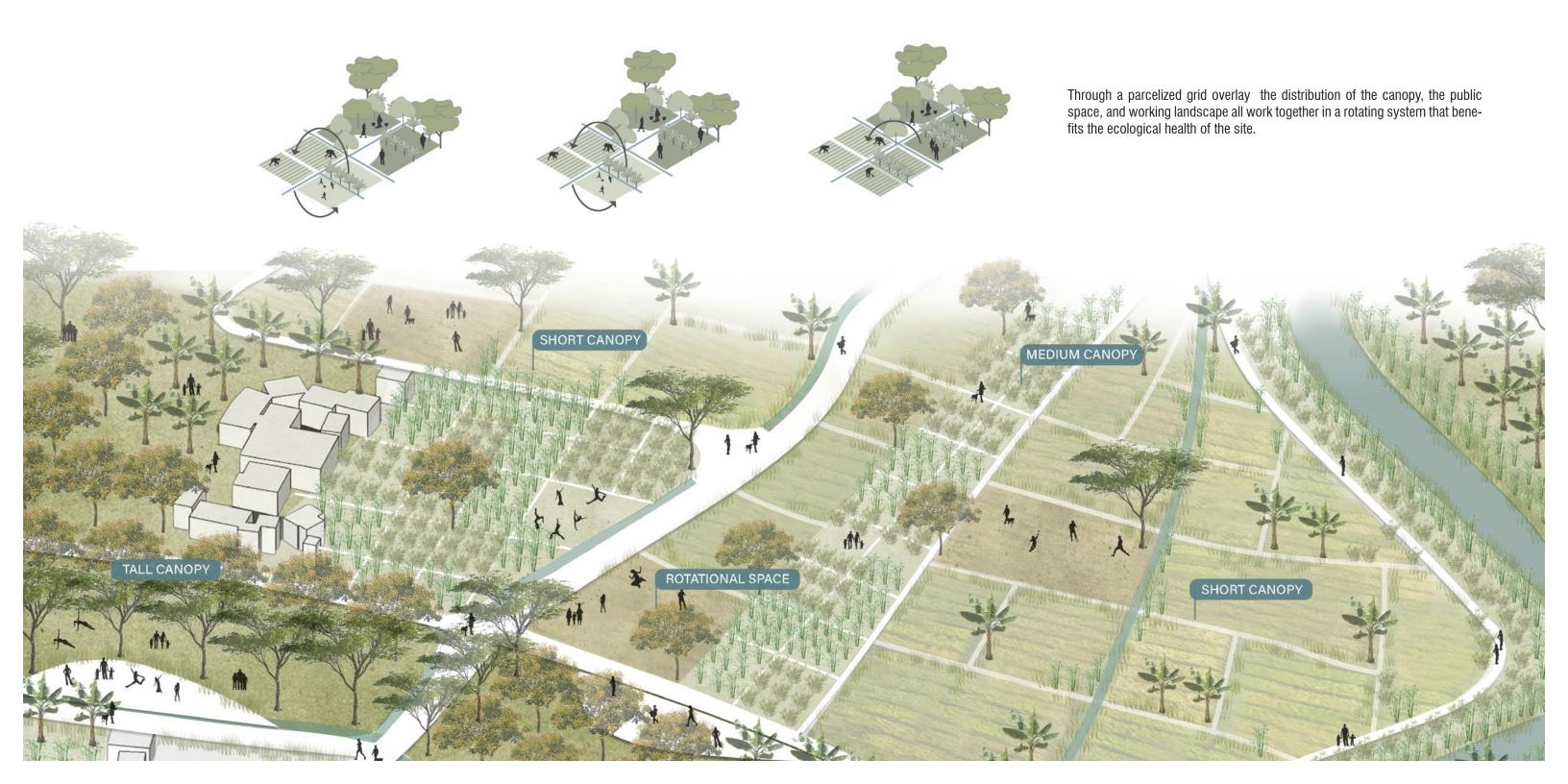


WORKING LANDSCAPES

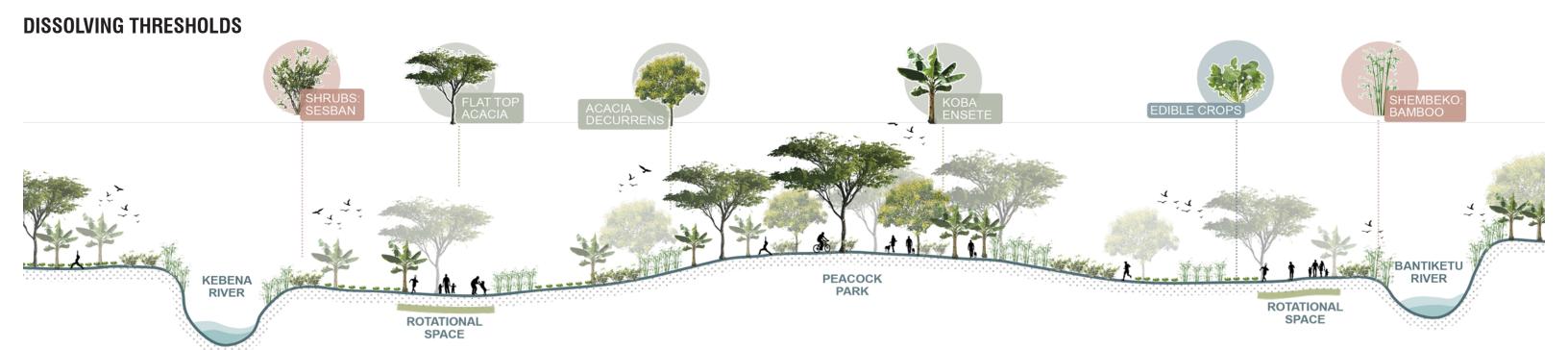
A canopy of engagement



By weaving the fabric of working landscapes and the public park together the space has the potential to provide a canopy cover that increases the ecological health of the site, while maintaining a high level of productivity and challenging the city's master plan that would eradicate urban agriculture in the favor of mono-functional "park".





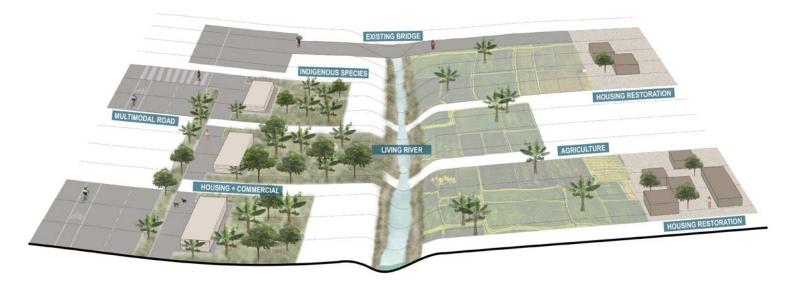






GROWING HABITATION

Cooperative housing and stewardship as a model for land management



Housing on this site, and across Addis, can learn from the structure of the cooperative and take advantage of government funding to develop a cooperative housing structure. Interwoven with the new housing system typology, the design involves formation of a new economic corridor by the road, activity plazas for the public and an organically emerged and growing local market throughout the housing neighborhood.









02

FALL 2019

URBAN DESIGN STUDIO II
THE CLIMATE CRISIS: GREEN NEW DEAL IN THE HUDSON VALLEY

Green it, Clean it!

"Revitalization of IBM-Tech city through a phytoremediation process"

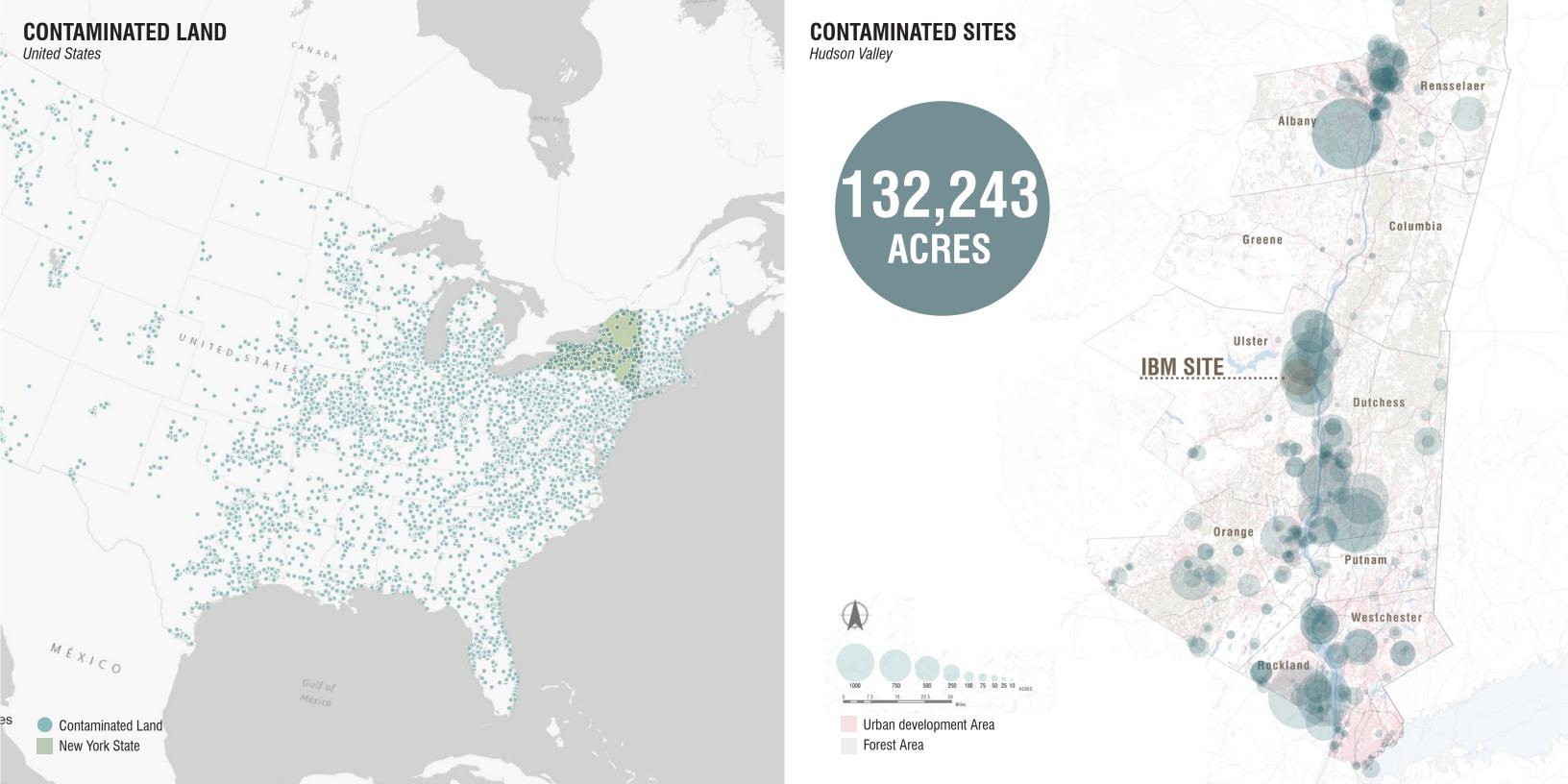
IBM Tech City, Kingston, New York

Instructor: Kaja Kühl, Jerome Haferd, David Smiley, Dragana Zoric Team: Danwei Pan, Pratibha Singh, Zixuan Zhang

Around 130,000 acres of land in the Hudson Valley have been contaminated by the direct and indirect influence of industries. Our project proposes to transform these wastelands into community assets that can tackle contamination, while improving soil health, sequestering carbon and restoring the productivity of the land.

This process enables us to open up the site to the people and develop further relationships with the surroundings, providing recreational and economic benefits for the community.

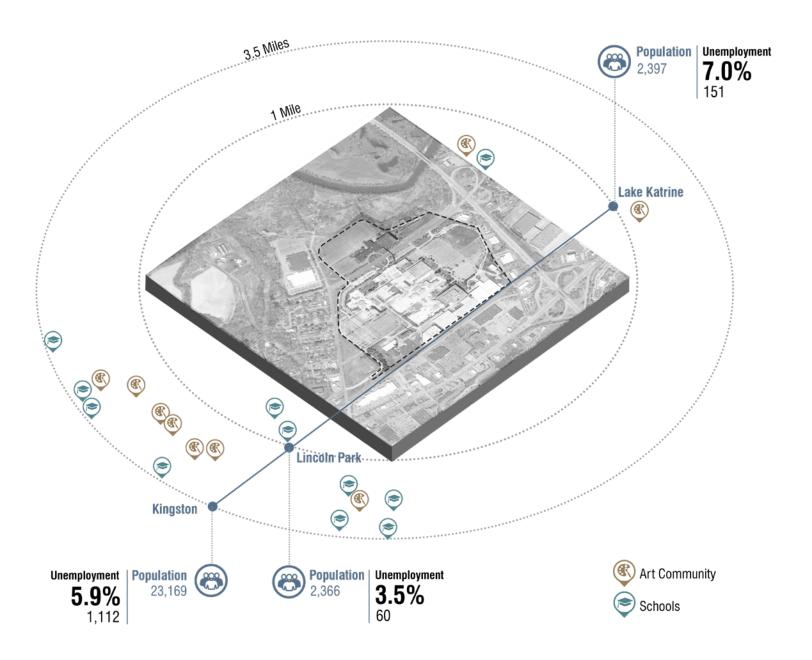
The programs generate a wide range of jobs in research and manufacturing sectors, as well as low skilled maintenance jobs, supporting the low income and deindustrialized communities and strengthening the local economy. These sites become places for continued research and education about nature as an enabling infrastructure.

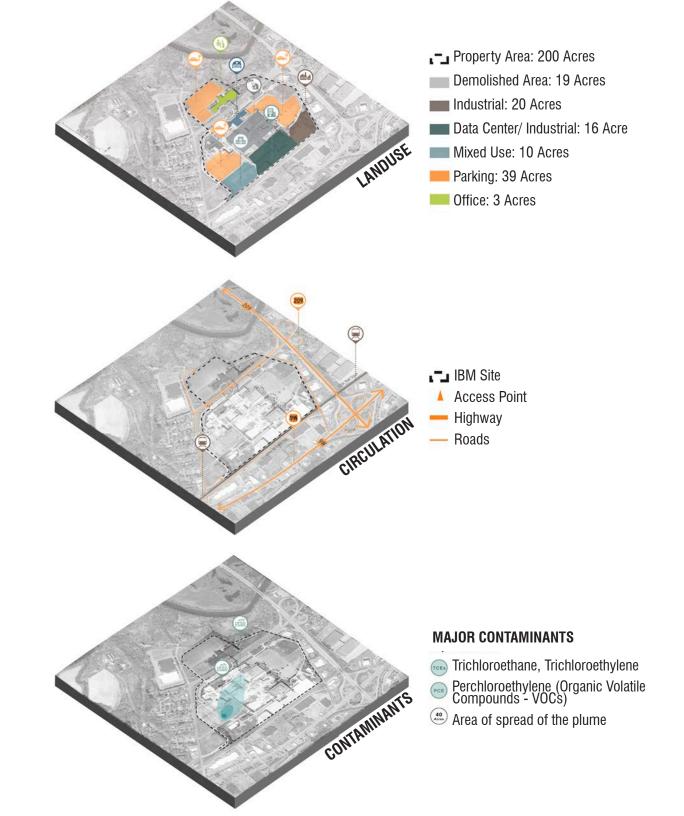




SITE ANALYSIS

IBM Kingston, NY





Plant Materials can be obtained from: Environmental Groups Esopus Creek Conservancy Brownfields Utilization Investment Ulster County Industrial Developmen Brownfields Revitalization and DOD/DOE/EPA Strategic Environmental Augustine Nursery and Local Development Act and NYS Agency- Uniform Tax Exemption Policy Environmental Restoration Act 2001, EPA Research and Development Program, iverkeeper, Scenic Hudson Catskill Native Nursery DEC Brownfield Cleanup Program can provide incentives for development Brownfields and Land Revitalization NYS Empire State Development echmer Nursery Garden Center Woodstock Conservancy both support development on Program, NYS DEC Environmental Brownfield Cleanup Program, National Organica Garden Supply Building Materials such as Reclaimed Restoration Program and NYS Department Science Foundation as well as NYS win Ponds Nursery Institutional/ Educational/ Research wood, Recycled Steel, Stabalized Mud of State Brownfield Opportunity Areas Department of Environmental International Phytotechnology Society Columbia University, Cornell University Victoria Gardens Nursery Blocks and Concrete can be used Program provide direct funding Conservation provide aid for research Northern Dutchess Botanical Gardens Bard College, SUNY **Target Groups** Deindustrialized communities Research Scientists Research Assistants Maintainance Agricultural Packagin Low education Research Center Green House 1,500 Employees 200 Acres transferred to Poughkeepsie 2050 1956 1985 2022 2030 1995 2019 Phytoremediation Begin Food Processing Center

CHALLENGES

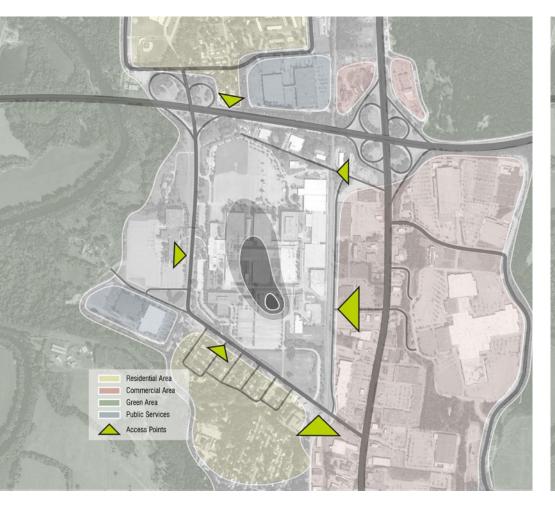
IBM acquired the site in the 50s, and the local economy flourished and offered a lot of high paying jobs. However it didn't last long due to after its closure, the environmental problems were revealed. IBM left significant traces of contaminants on site without taking care of it. It left a potential health risk to the community and the polluted runoff will go to the nearby creek. IBM left and the current owner owes a large amount in back taxes, which has put the site in debt.

OPPORTUNITIES

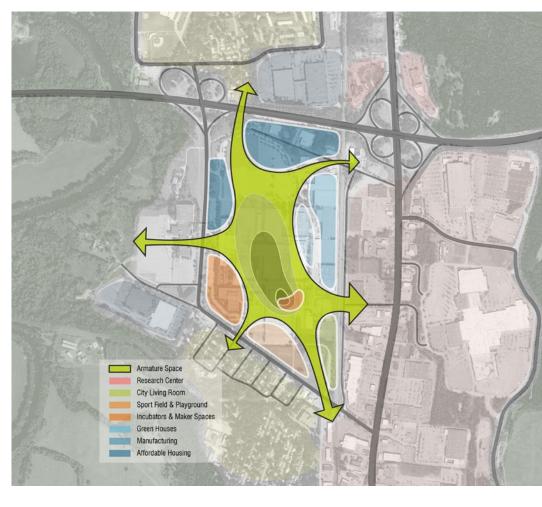
Environmentally, phytoremediation will clean up the contaminants embedded within the soil, but also provide clean air and sequestering carbon at the same time. The natural landscape will be the leisure areas for the local community. We envision the programs will help the economy to stay out of the red by the time when the gardens are fully in place. Different programs will constantly offer a wide range of jobs to attract people with different education backgrounds.

REVITALIZATION OF IBM SITE

Timeline, Funding and Policy







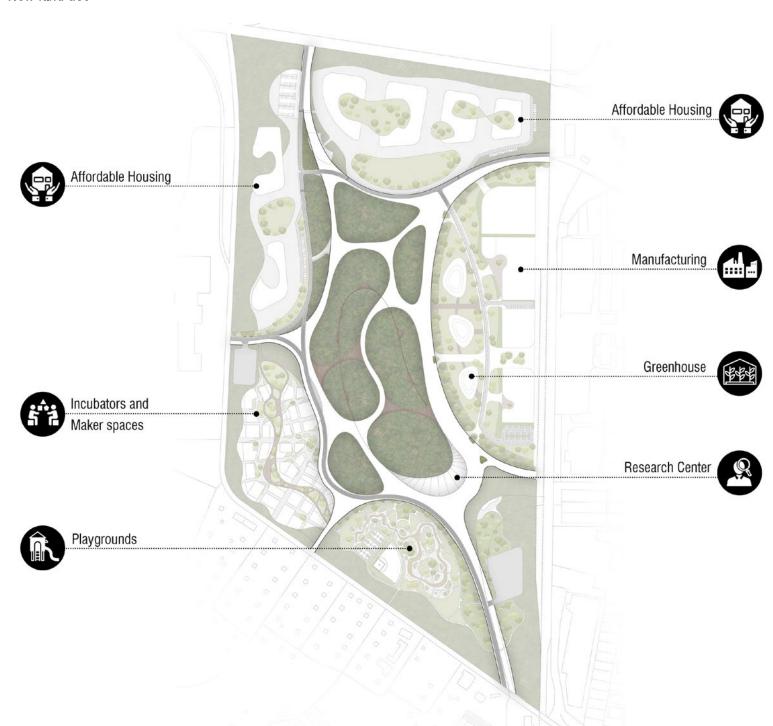
After being demolished, our site is still isolated, left with plenty of vacant space. In order to revitalize IBM, we start from contamination. The polluted area is located in the middle of our site, with 40 acres area and directing to the Northwest.

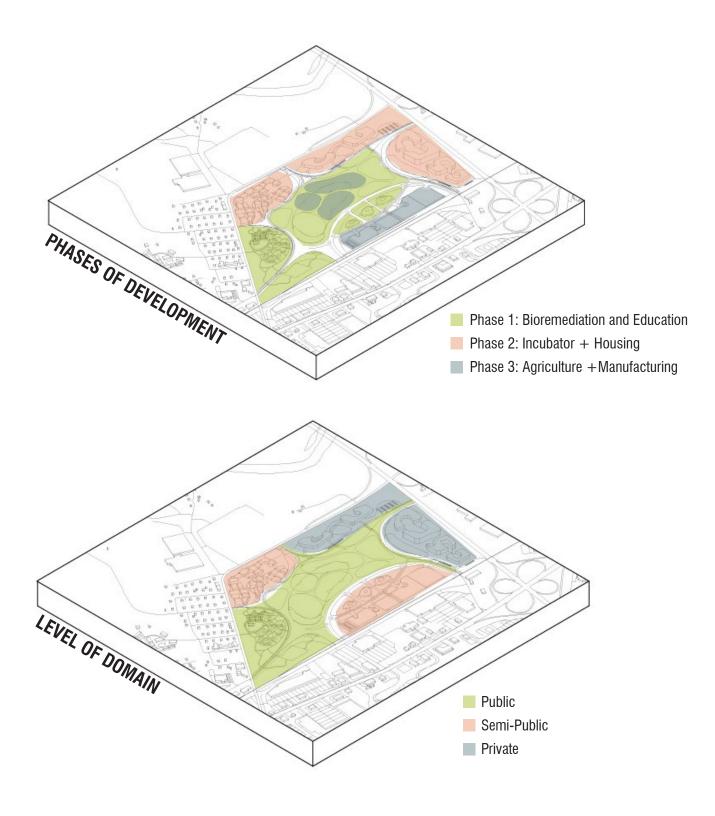
We create 6 access points to the natural, commercial and residential area of surroundings. Then we make the connections and invert out to reach the neighborhood, a green armature that can support different programs on our site.

The phytoremediation garden sits at the middle with the research center located beside the plume shape. Housing is provided for people who work on site and nearby. This area is incubator space that can be rented out to small businesses. Sports fields and playgrounds will be located on the interface to the community. Our project has 3 main focuses: Phytoremediation & education; Production; Living & Recreation

CONCEPT DIAGRAM

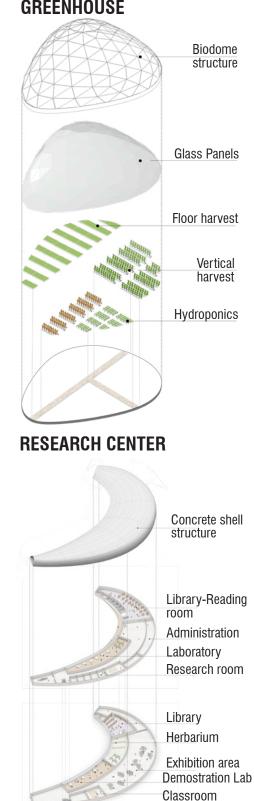
New land use





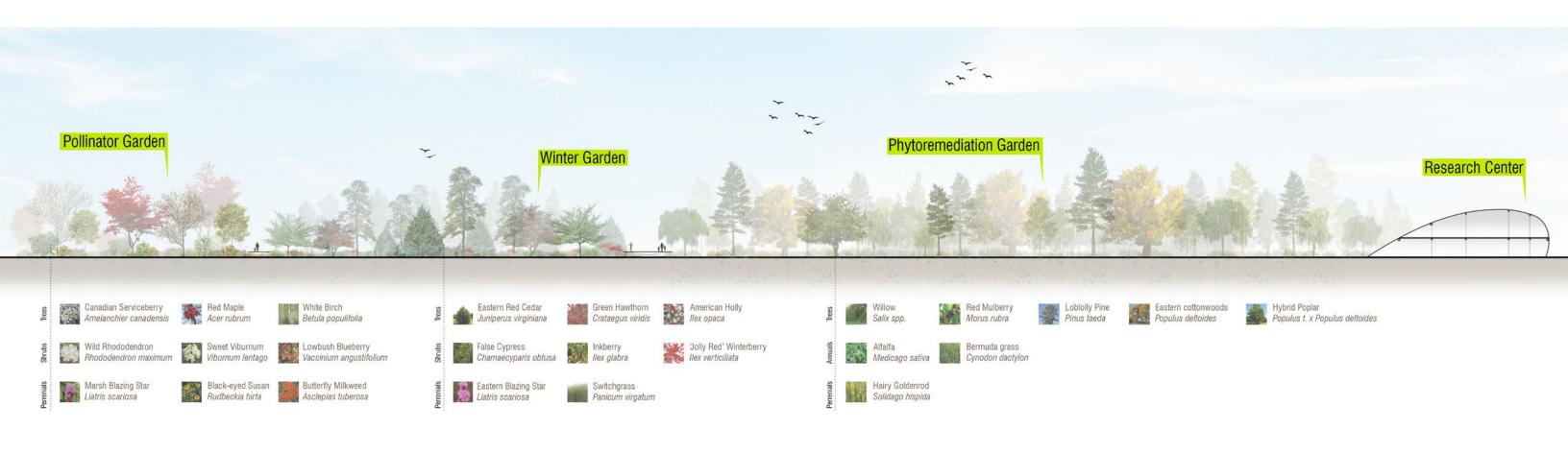
SYSTEMS New IBM Kingston site Plume Armature Space Bicycle Lane Surrounding Transportation Internal Transportation (\mathbf{P}) Parking Lots Research Center City Living Room Sport Field & Playground Incubators & Maker Spaces Green Houses Manufacturing Affordable Housing Phase 1 Phase 2 Phase 3






PHYTOREMEDIATION GARDENS

Armature spaces

















03

SUMMER 2019

URBAN DESIGN STUDIO I URBAN DESIGN THROUGH TRANSFORMATIVE SYSTEMS

The Hackensack River waterfront

"A new equitable Transport Orientated neighborhood"

Hackensack river, Jersey city, New Jersey

Instructor: Tricia Martin, Nans Voron Team: Zhou Wu, Angus Palmer

The Hackensack River side of Jersey City is regarded as the forgotten part of town by its residents. The intended design site is bookended by Lincoln Park and the imminent Bayfront Development. The primary objective of the design is to create an equitable transport orientated locality that benefits the existing community, and will also instigate future urban growth.

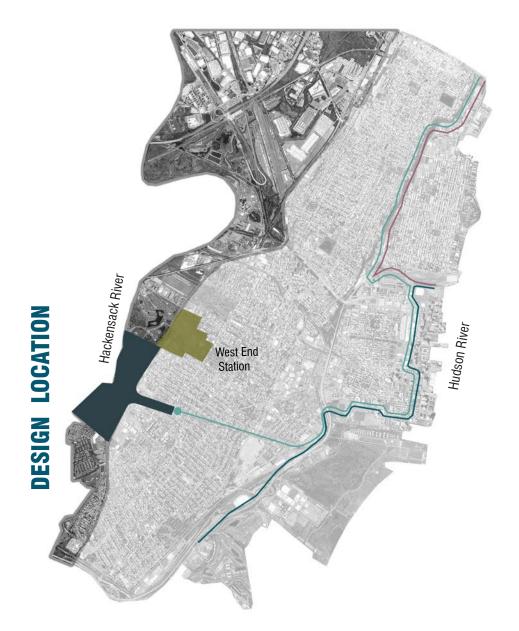
This vision can be achieved through the enhancement of three correlated systems that have a distinct reliance upon each other.

Firstly, the locality needs to be better connected with effective sustainable transport options. This will provide an opportunity to create a unique multi-functional retail setting around the transit hubs.

The development of community initiatives in the retail area, will serve the purpose of providing assistance and support to the existing lower income households. This will ensure local networks can be developed,

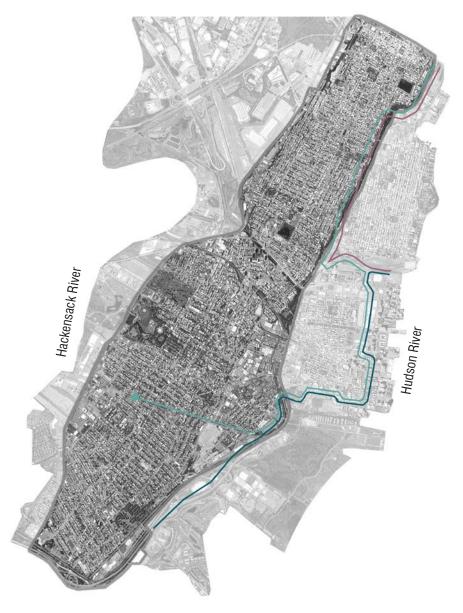
URBAN CHARACTER: JERSEY CITY

Diagnostics



HACKENSACK WATERFRONT

- Established industry to the north
- Detached from public transport
- Low population density
- Mixed property values
- Medium to low income households



CENTRAL JERSEY CITY

- Mixed zoning and land use
- Partially connected with public transport
- Mixed population density
- Lower property values
- Lower income households



HUDSON WATERFRONT

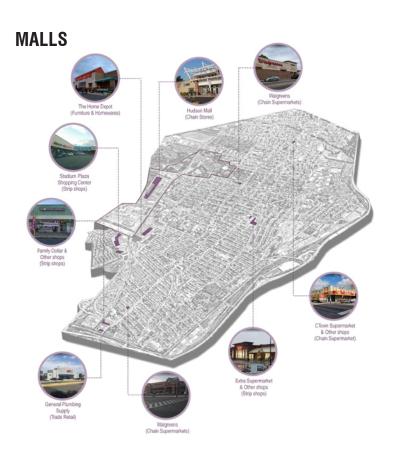
- High rise development & port connections
- Well connected with public transport
- High population density
- High property values
- Medium to high income households

DISPARITY OF JERSEY CITY

Retail options

SPATIAL DISCONNECTION

Hackensack river



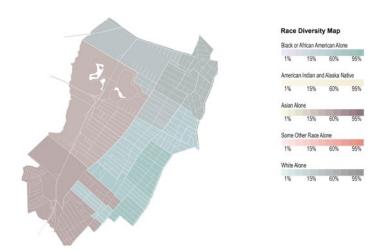
FOOD OPTIONS

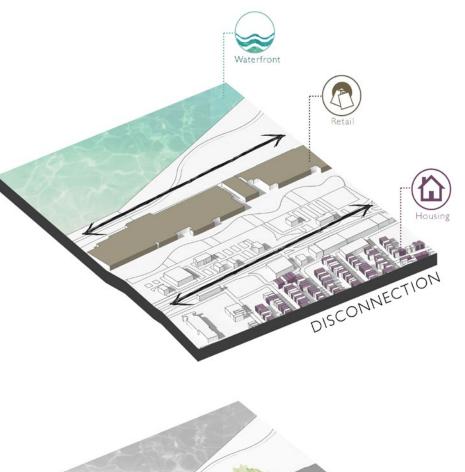


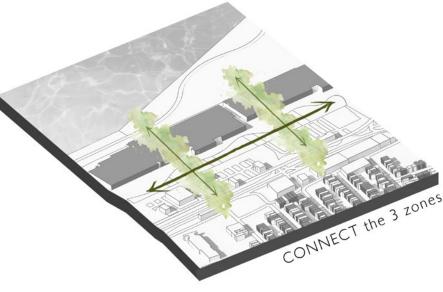
GENTRIFICATION AND DISPLACEMENT



CULTURAL DIVERSITY







CONNECTIVITY

LIGHT RAIL EXTENSION

Hackensack river



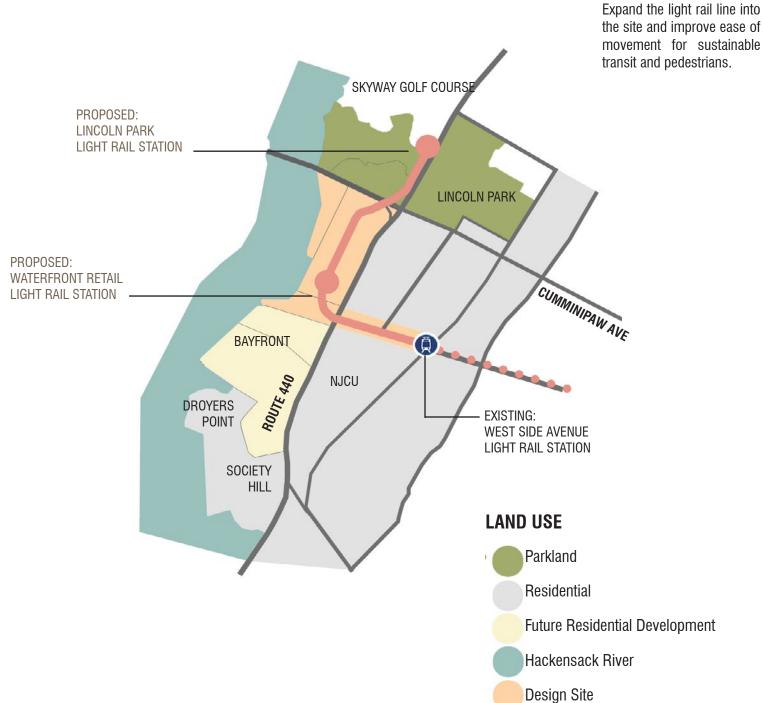
Expand the light rail line into the site and improve ease of movement for sustainable transit and pedestrians.

Will promote urban growth.

Will anchor retail.

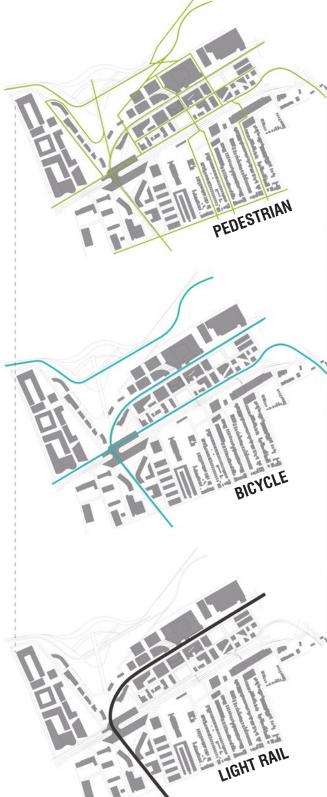
Will improve access to jobs and create economic opportunity for low-income and working families.





MOVEMENT SYSTEMS

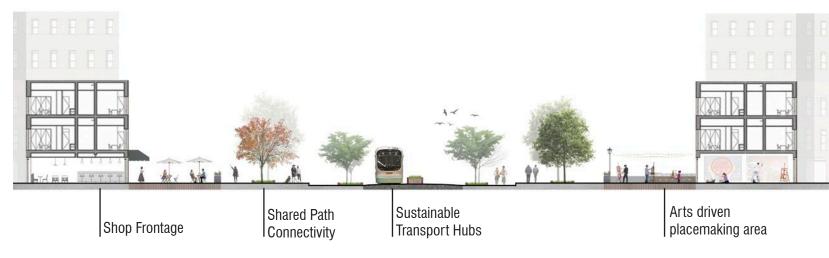
Hackensack river









SECTION A - A



SECTION B - B





RETAIL



Create a multi-functional location through new specific forms of retail and community based facilities.

Create a multi-functional and unique setting.

Create a place that is destination as well as an experience

Create a retail identity that is reflective of the existing; and potential future demographic



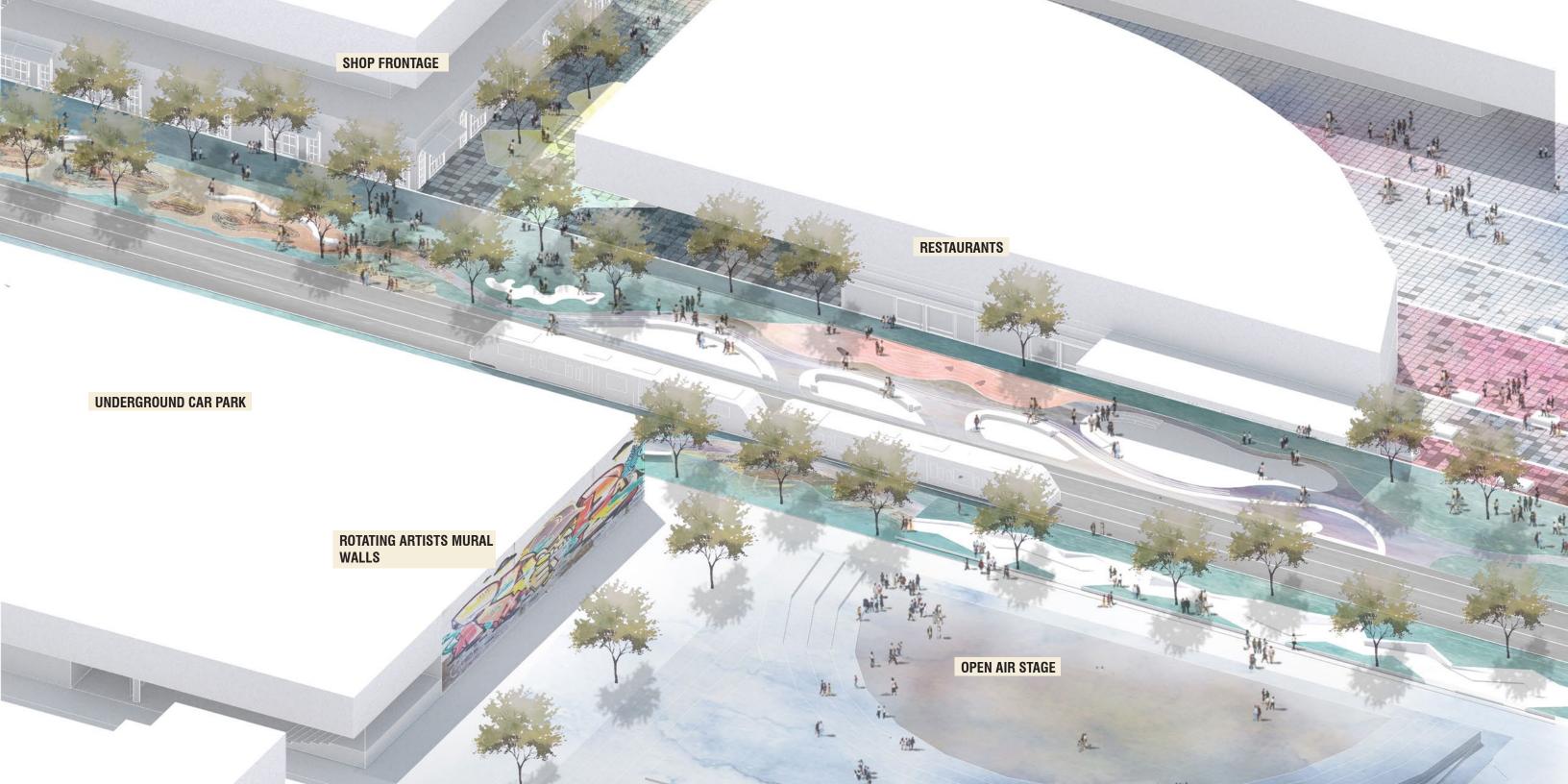




SECTION C - C



SECTION D - D



COMMUNITY INITIATIVES



Support local communities through economic and social initiatives and networks

Provide support initiatives to ensure existing residents aren't displaced.

Provide assistance to the existing community so they can maintain and develop their networks and business opportunities.

Provide mechanisms that promote the diversity of the local identity; whereby enriching the uniqueness of their retail location



FOOD AND URBAN AGRICULTURE





MARKETS








GARDENS

SALES TO LOCAL FOOD PROVIDERS & VENDORS



ECONOMIC AND LOCAL BUSINESS SUPPORT



NETWORKS





JOB & SKILLS TRAINING



INCENTIVES FOR **NEW BUSINESSES**



OFFICE SPACE



PROMOTION

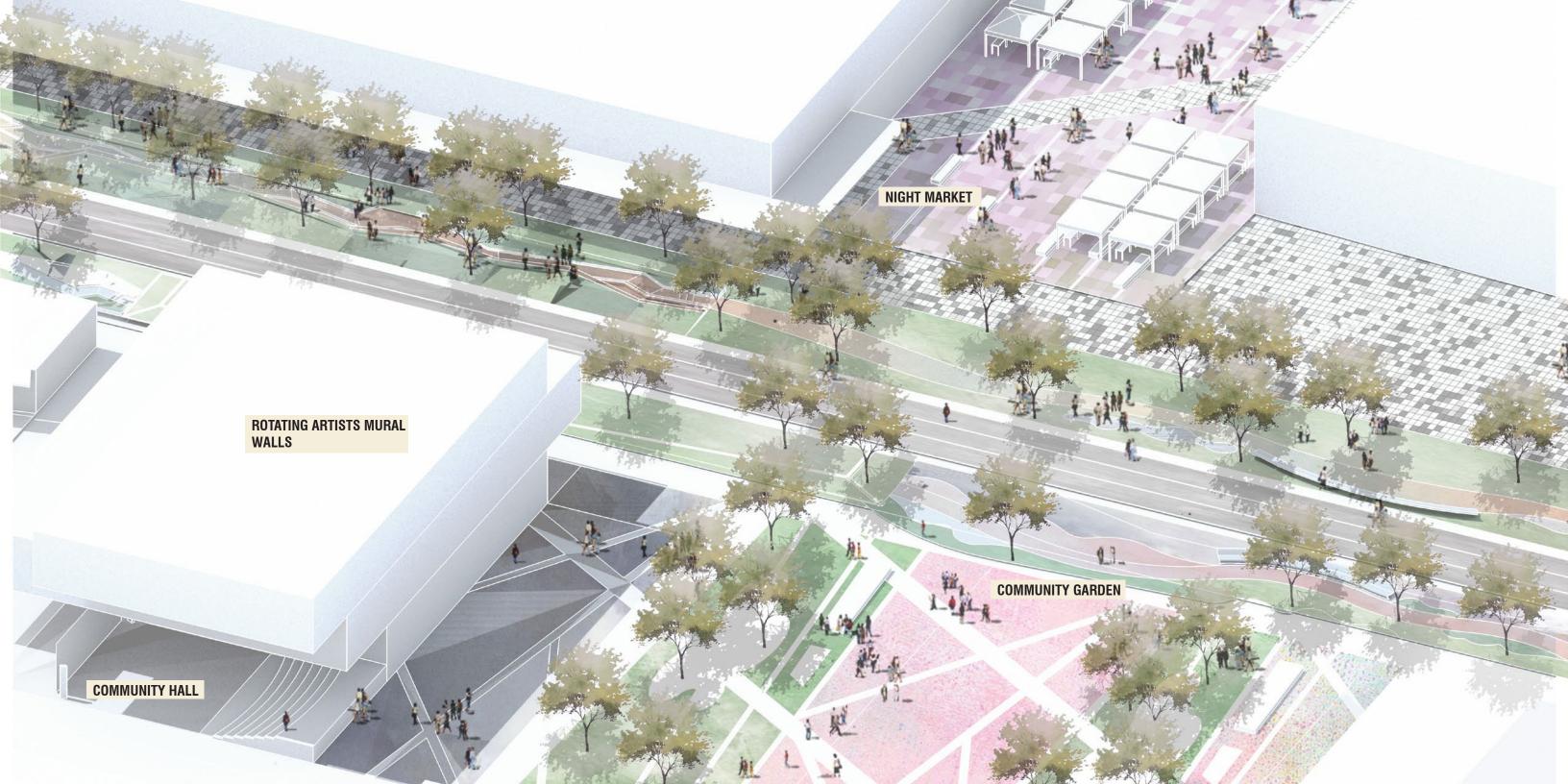
& CENTER



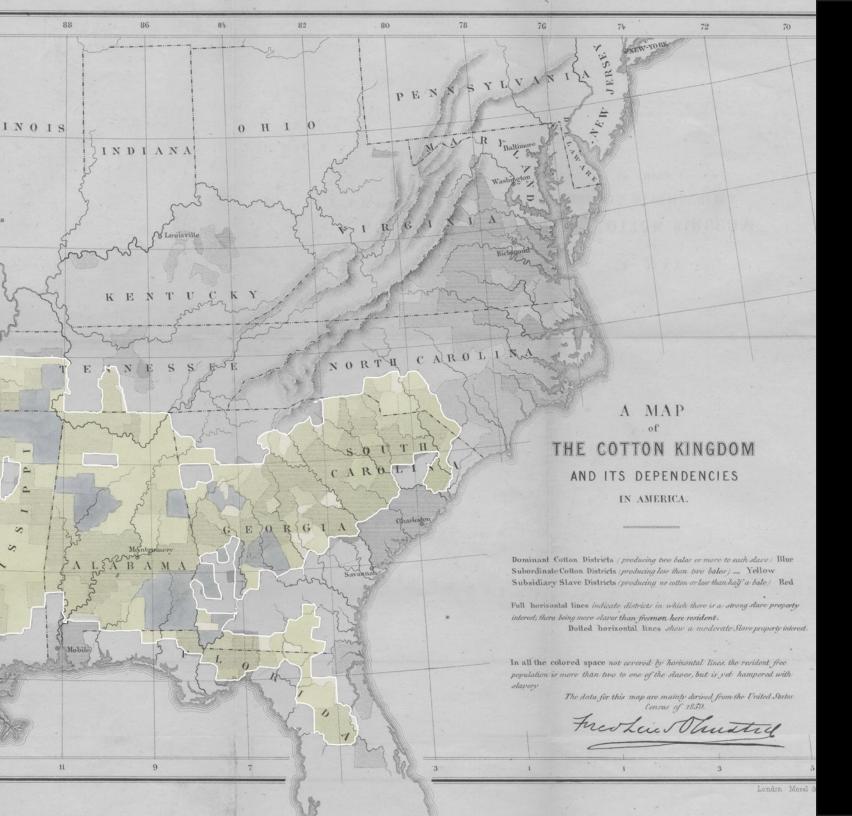




ARTS DRIVEN PLACE MAKING



Hackensack River Creating a multi-functional location through new specific forms retail and community based facilities Improve livability through the site by opening up the waterfront and creating public spaces Creating areas that will be vibrant Improve ease of movement for sustainable transport and pedestrians Expand the light rail line into the site Route 440 Light Rail Green Infrastructure Pedestrain Supporting existing lower income families Retail to prevent displacement through effective strategies Community Initiatives Affordable Housing & Office Open Plaza **Existing Building**



04

SPRING 2020

COTTON KINGDOM, NOW.

Colfax and the Calhou Plantation

"Perseverance over Politics and Plantation"

RED RIVER, COLFAX, LOUISIANA

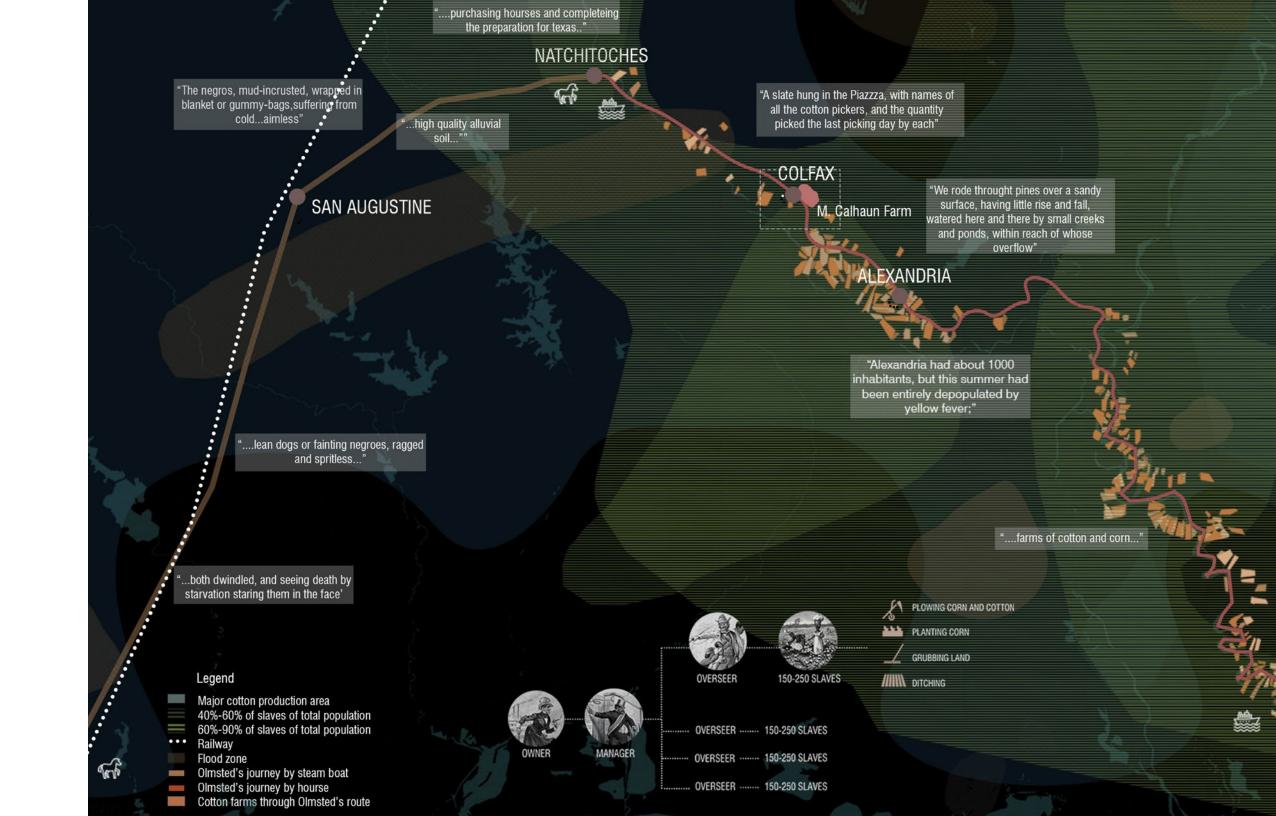
Instructor: Sara Zewde Team: Alvi Rahman Khan

In 1850, Frederick Law Olmsted embarked on a knowledge-seeking journey from New Orleans to Texas. He visited a number of the largest cotton plantations in the South, including the Calhoun family estate in Lousiana. After Southern slaves were freed by Abraham Lincoln, these freedmen would start share-cropping and tenant-farming on the same or similar plantations of their former servitude, thus continuing their lives of extended indigency. Thereafter, a few large-scale plantations would transform into full-sized cities, due to acreage and population, such as the Calhoun estate.

In 1869, part of the Calhoun estate would form the town of Colfax, with its citizenry comprised of a significant number of former slaves.

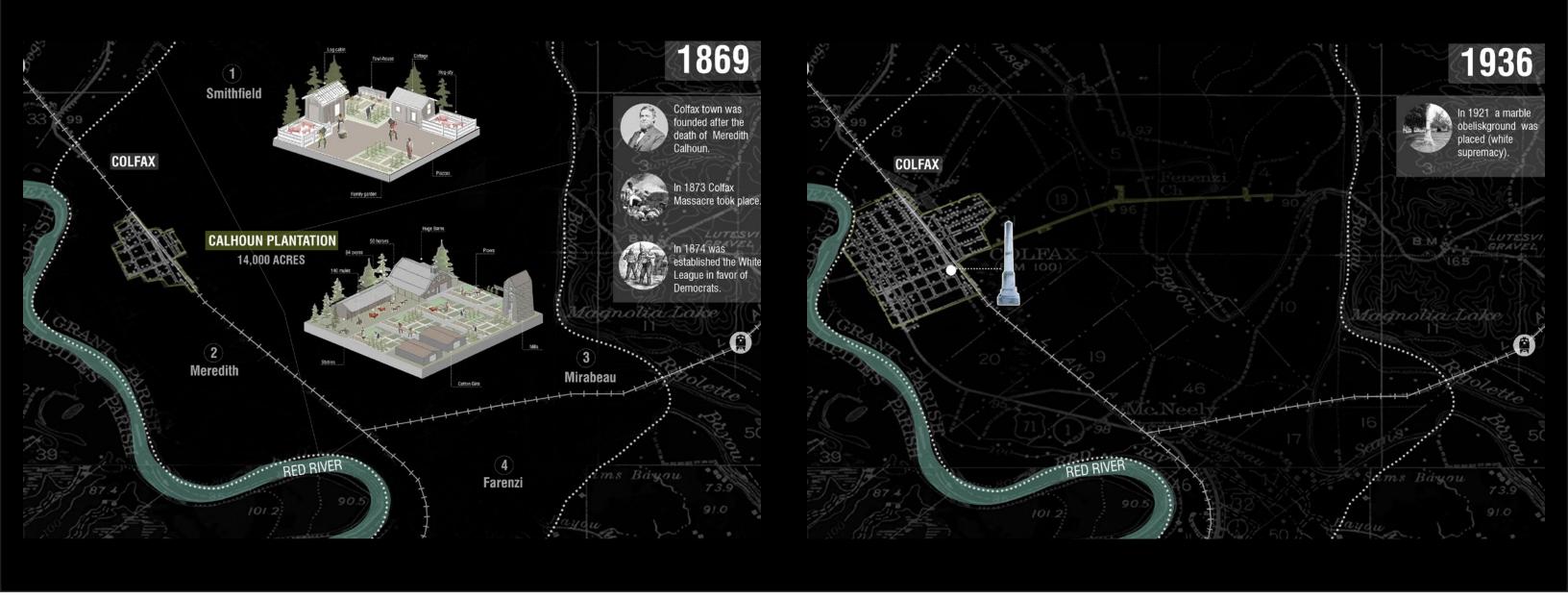
During Reconstruction, this black community would consistently have their inherent rights held in jeopardy, leading to racial tensions between the whites and blacks, along political party lines. This issue would ultimately reach its zenith in the Colfax Massacre, in which 153 African Americans were murdered by white Southerners.

After the Voting Rights Act, blacks received empowerment through the right to vote. However, due to gerry-mandering and other acts of disenfranchisement, they were deprived of black representatives. Today, Colfax has a population of 70% African Americans and a black mayor, yet sadly, 46% of the population is impoverished.



VISUAL LITERARY ANALYSIS

Colfax, The red river and the Calhoun cotton plantation



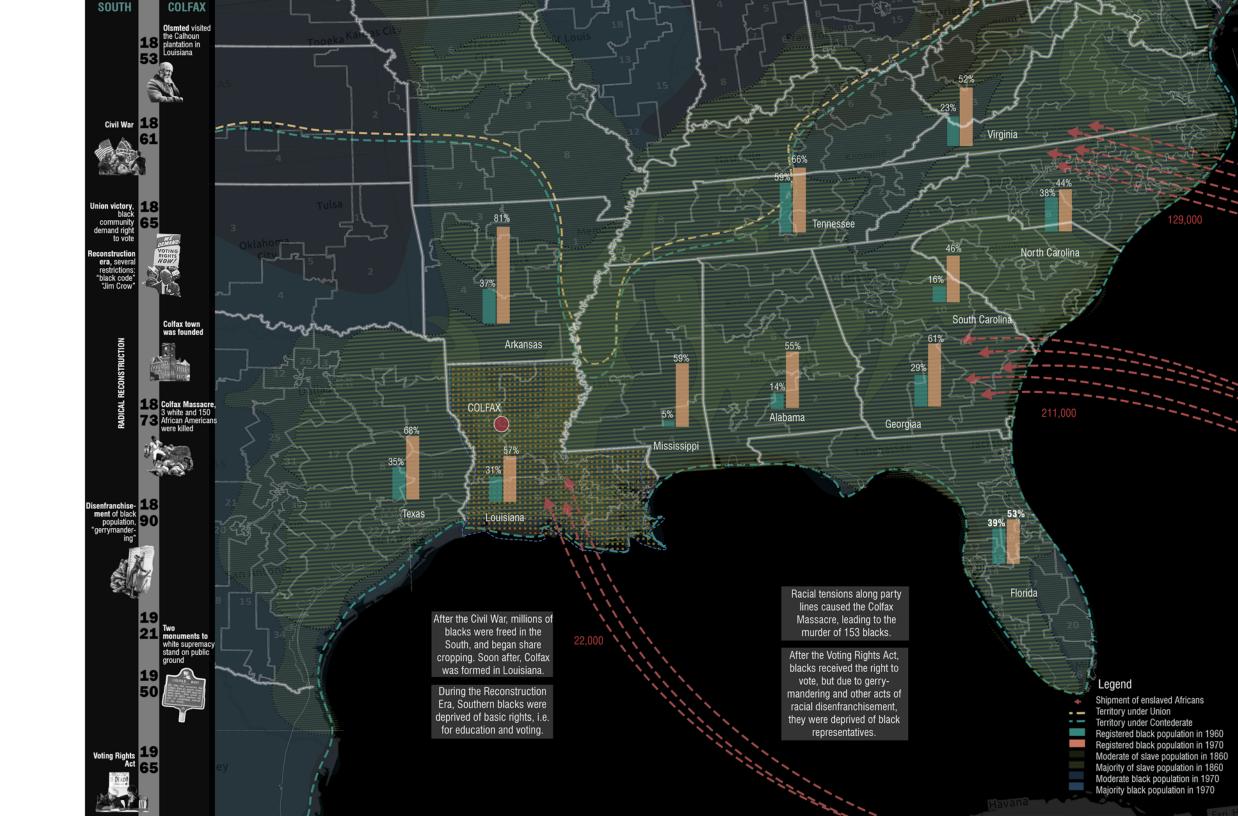













RE-PRESENTING THE KINGDOM

Colfax, The red river and the Calhoun cotton plantation



05

FALL 2019

ARCHITECTURAL PHOTOGRAPHY: FROM MODELS TO THE BUILT WORLD

Ghosts in the Shell


"Finding interest in the everyday"


NYC, New York


Instructor: Michael Vahrenwald
























06

SUMMER 2019

READING NEW YORK URBANISMS, RNYU

Urban Derive


Jersey city, New Jersey

Instructor: Cassim Shepard






















Anai Perez Manrique

Columbia University, GSAPP M.S. in Architecture and Urban Design

ap3888@columbia.edu 347-207-2236

