

UNI:nd2669

2021-2022

M.S.AAD, Columbia University, USA

Ningyuan Deng UNI: nd2669 Address: 784 Columbus Ave, Apt 10G New York, NY, 10025 Tel: 646-207-2745 E-mail: nd2669@columbia.edu



Selected Works at GSAPP

Contents

[Wildlife Think Tank] -Design a Think Tank on a Hill in Los Angeles	01
[Virtual Art Studio] -Redesign Brooklyn-Queens Expressway (BQE) Triple Deck	07
[It is Still Extracting] -Loudreading for Damage From Oil Extraction	15






-Design a Think Tank on a Hill in Los Angeles

ADVANCED STUDIO VI: Architecting: A Think Tank in Los Angeles Site: Los Angeles, California, United States Collaborator: Jialu Deng Contribution: Concept 60%, Modeling 50%, Drawing 50% Instructor: Galia Solomonoff March 2022 - April 2021



Our site is in the boundary of Santa Monica Mountains, near 405 corridor. It's covered by hundreds of local plant and animal species. However, these wildlives are in danger because of urbanism, natural disaster and climate change. Therefore, we decide to design a wildlife think tank for Santa Monica Mountains.

> Wildlife in Santa **Monica Mountains**





Wildlife Above People

On the Same Level

We are also thinking about wildlife through sections. We explored the relationships between animals and human beings and propose three architecture prototypes. The first one is wildlife living above people. The architecture is more like earth-covered building. The second one is that human beings and wildlife exist on the same level. People mainly have activities in architecture, and animals mainly live outside of buildings. The third one is people above wildlife. Architecture not only provides space to human, but also offers shelters and passages to animals.



Wildlife Elevation



Site



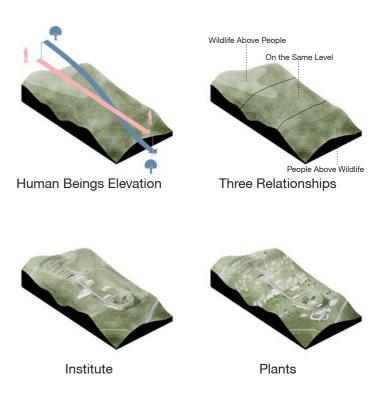
Exhibition and Theater

According to our research, the Santa Monica Mountains are home to 11 vegetation communities, which are derived from 26 vegetation associations identified by the California Natural Diversity Database classification system. We divide 11 communities into main three categories. Herbaceous area Forest area and aquatic environment area. All these different environments will be assigned to the site. In this way, visitors can enjoy all species as they go through the site, rather than spending several days visiting entire Santa Monica Mountains.

Wildlife Diagram

People Above Wildlife

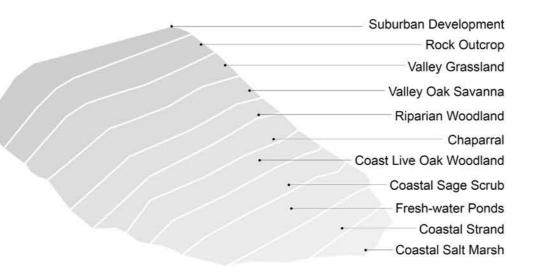
Three Relationships Between Animals and Human Beings



Massing Diagram 02

Landscape

In order to exhibit all types of plants in Santa Monica Mountains, we create eleven different environments for differnt plants. In this way, visitors can enjoy all kinds of landscape in this area as they go through the site.



Architecture

Along the long axis of the site, we set housing area, exhibition space, exterior theater and an institute in sequence. Different programs have different architecture prototype, which enriches the relationship between human beings and wildlife.



Exhibition

Housing

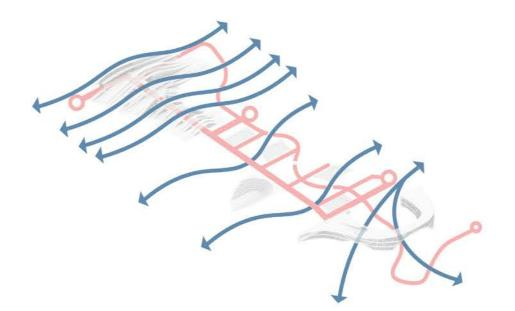
Exterior Theater

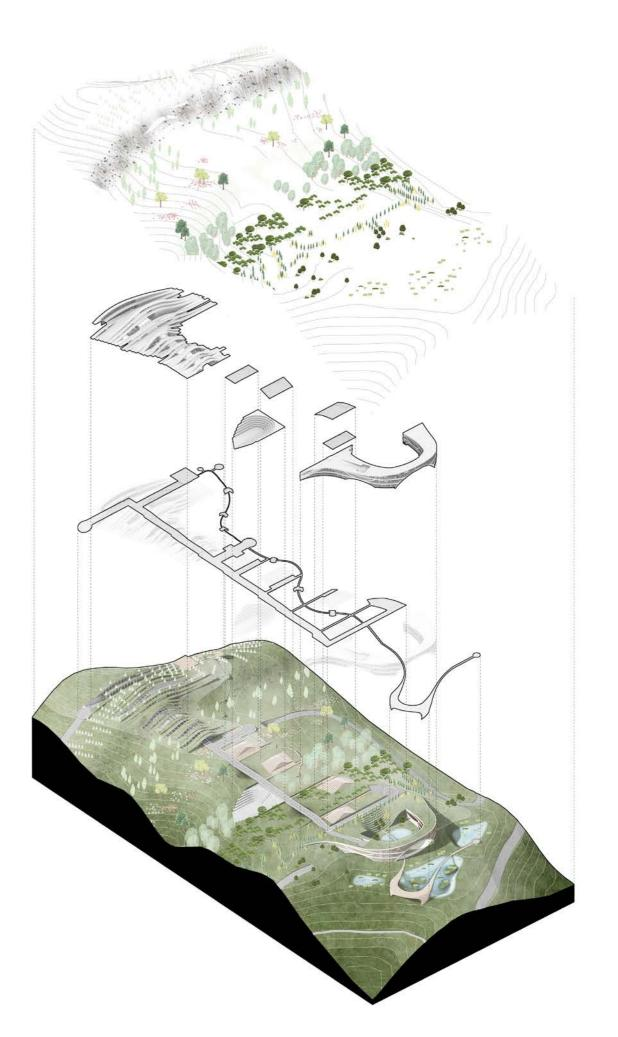
Institute

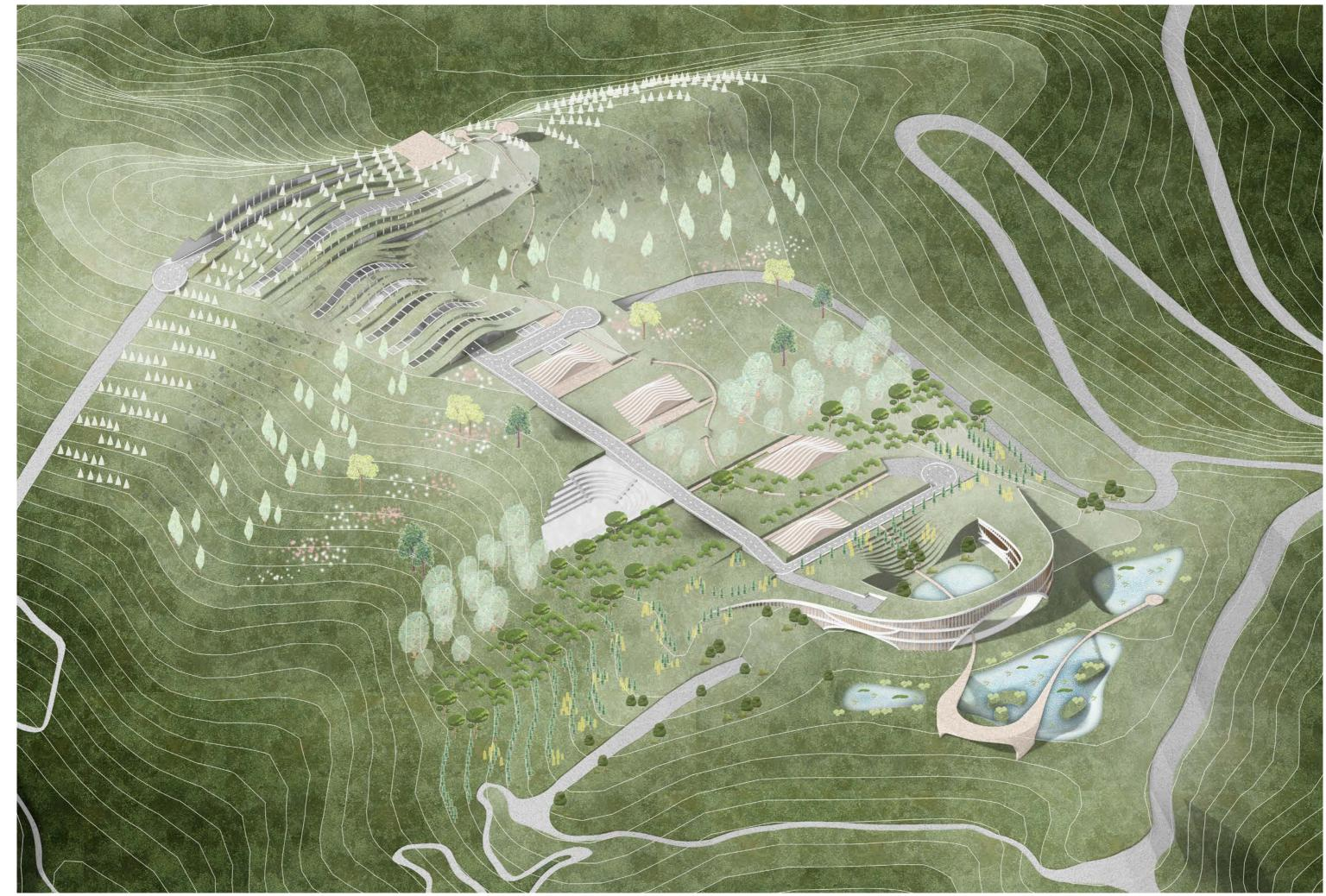
Circulation

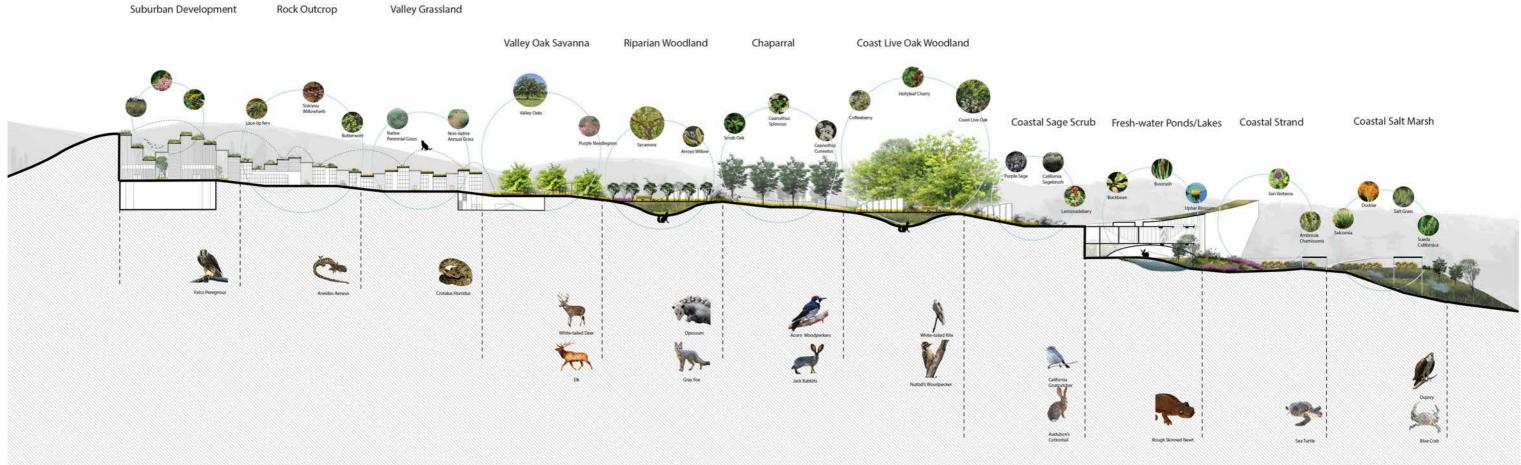
We are trying to create spaces for both human beings and animals. Therefore it's important to allow animals cross the site as well as human can have activities.

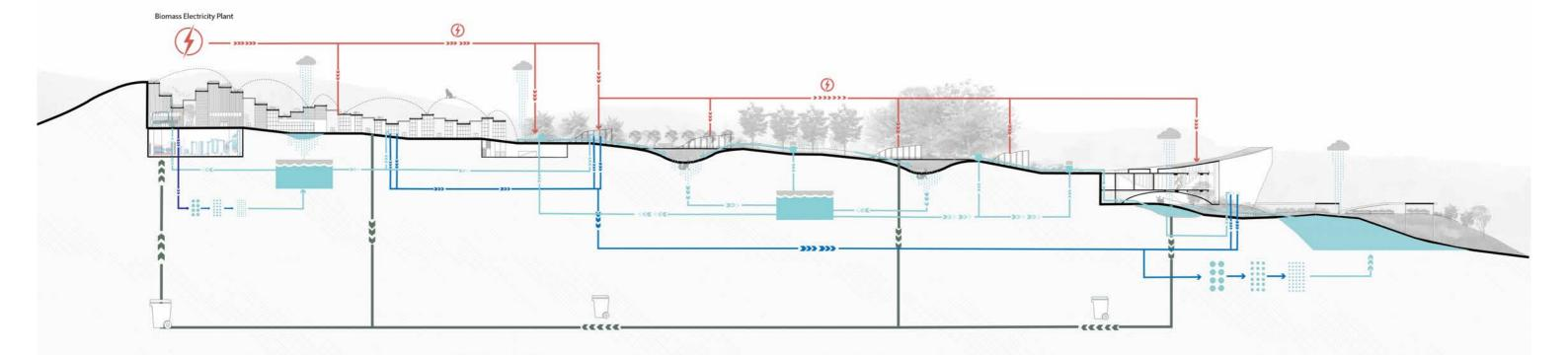








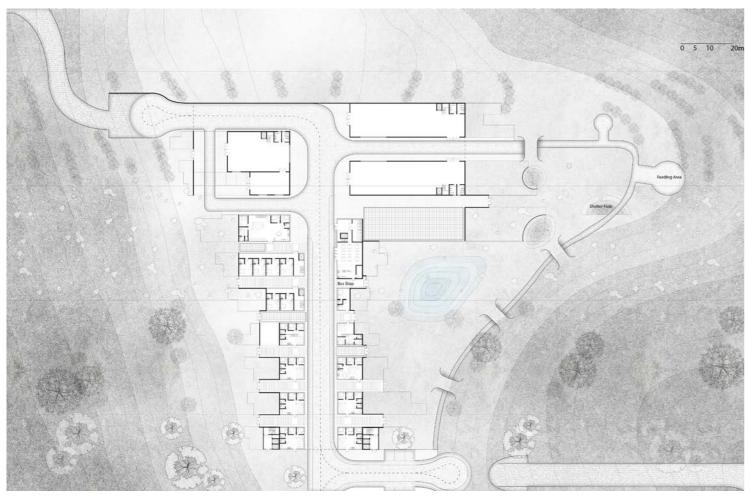


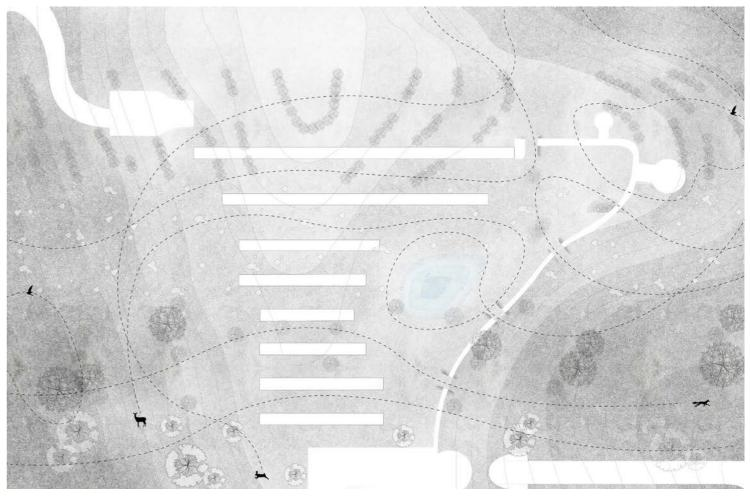


Long Section - Wildlife

Long Section - Water & Biomass Energy

08





Housing Plan for Human

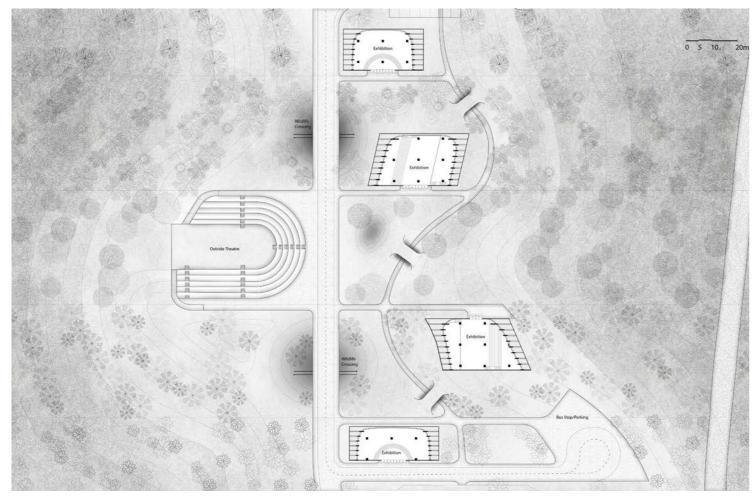





Housing Section

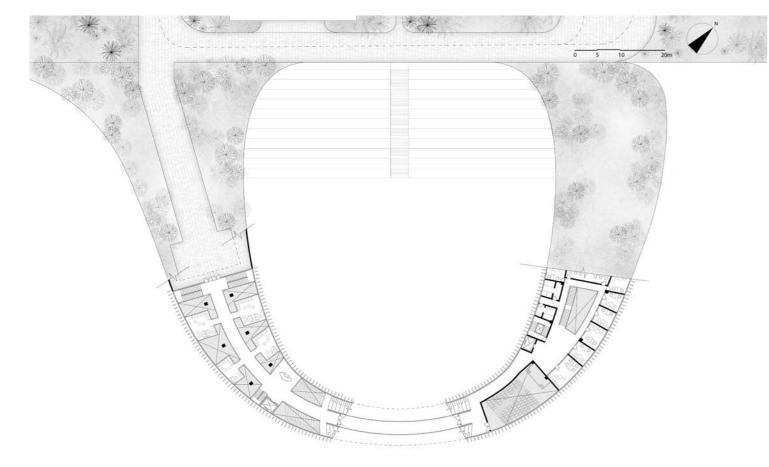
Housing Plan for Animals

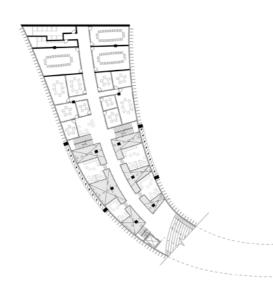
Housing Rendering



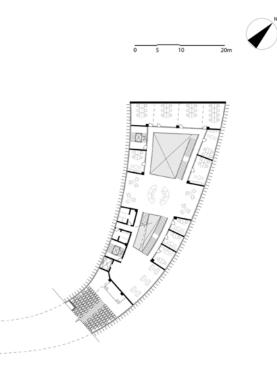


Exhibition Plan for Human

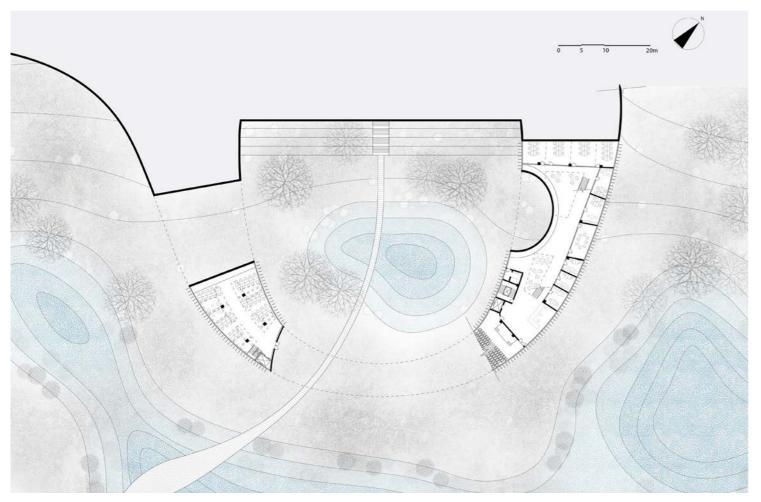


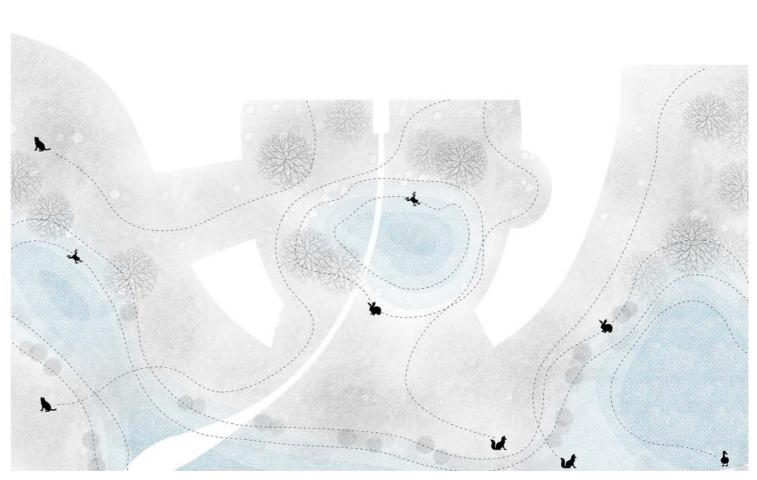


Exhibition Plan for Animals



Institute 2F Plan





Institute 1F Plan for Human

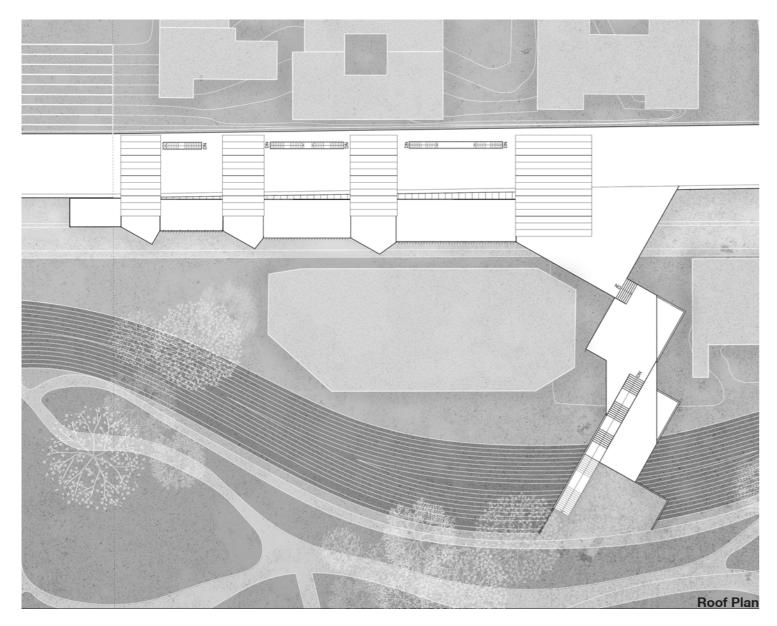




Institute Section

Institute 1F Plan for Animals

Institute Rendering 14



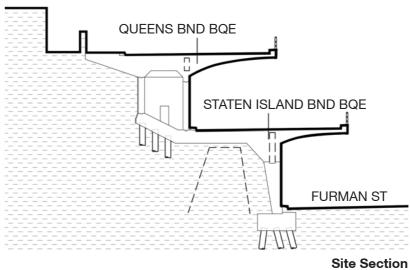
[Virtual Art Studio]

-Redesign Brooklyn-Queens Expressway (BQE) Triple Deck

ADVANCED STUDIO V: Extreme Scales Site: Brooklyn, United States Collaborator: Hao Zheng Contribution: Concept 50%, Modeling 70%, Drawing 60% Instructor: Laurie A. Hawkinson September 2021 - December 2021

"This historic legislation will: Repair and rebuild our roads and bridges with a focus on climate change mitigation, resilience, equity, and safety for all users, including cyclists and pedestrians. The Bipartisan Infrastructure Framework is the single largest dedicated bridge investment since the construction of the interstate highway system."







Site

Sunlight

Connection

View

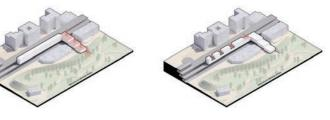
The Visual Art Studio is a place for artists, art students, and residents to work, meet and display work from all communities in Brooklyn. The VAS is located at the south end of the promenade accessed from the second and third levels of the newly imagined BQE Open Space, or from below in Brooklyn Bridge Park. The VAS provides programs such as an art market and visual art studios; which could include specific art facilities such as printing space and glass blowing facilities. Common spaces such as community shared spaces, and a cafeteria, and reading space are also imagined.

Site Observation




Site View





Terrace

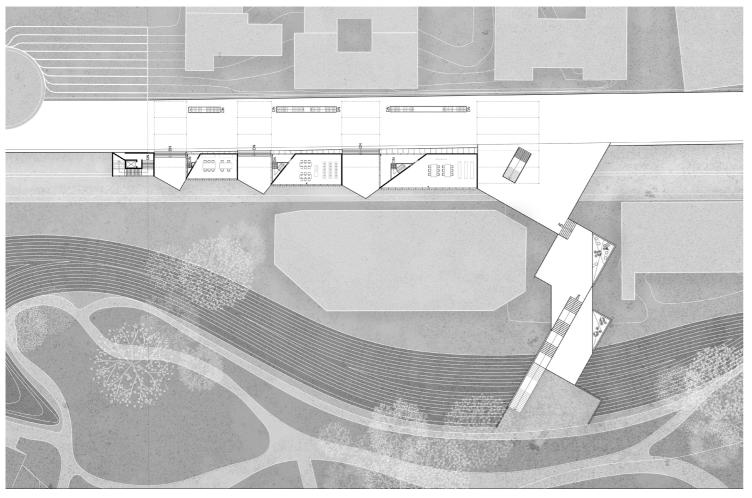




Entrance

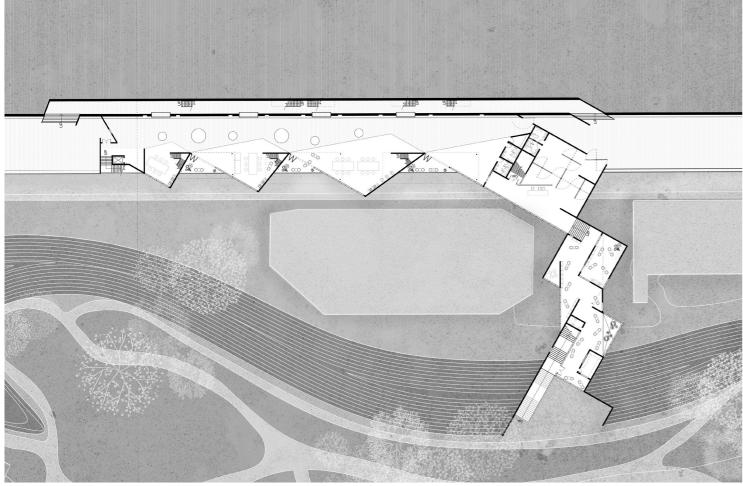
Canopy

Massing Diagram 16






QUEENS BND BQE Level Plan

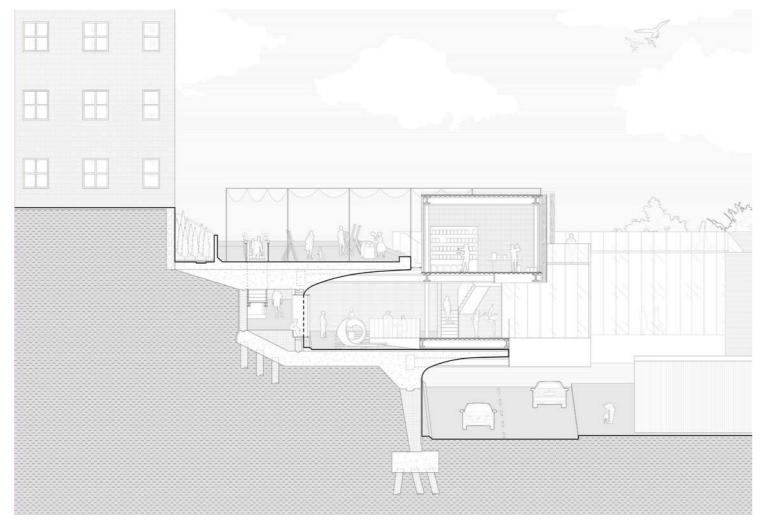




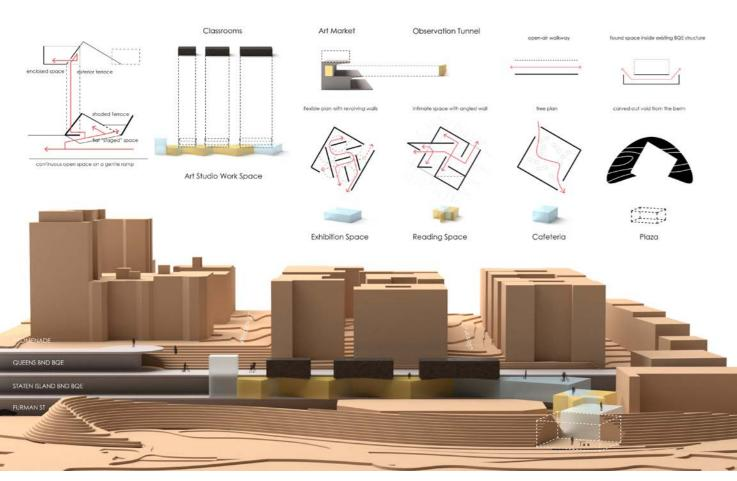


View From Brooklyn Bridge Park

Interior Rendering



Section







Program Diagram

Interior Art Studio Rendering

Exterior Art Market Rendering 20



[It is Still Extracting]

-Loudreading for Damage From Oil Extraction ADVANCED STUDIO: LOUDREADERS PLANETARIUM Individual Work Instructor: CRUZ GARCIA & NATHALIE FRANKOWSKI June 2021 - July 2021





Poster







A great loudreading is happening in the Asian Building. Its full name is Asiatic Petroleum Building, used to be the Shanghai office of Shell oil company. It went through war, revolution and opening-up in China. Now some parts of Asian Building are exhibition spaces and others belong to China Pacific Insurance, a company providing automobile insurance. Somehow, Asian Building always connects to oil.

Shell left Asian Building, but that doesn't mean it stops extraction. The simple truth is that it has been happening everywhere around the world and created numerous environmental problems. So we do a loudreading here, to let the public be aware that extraction is still happening, causing more problems.

Full Video: https://vimeo.com/581117999

Present - World



Loudreading Space



1900s - China



Present - China Oil Extration Footprint 22

Ningyuan Deng UNI: nd2669 Address: 784 Columbus Ave, Apt 10G New York, NY, 10025 Tel: 646-207-2745 E-mail: nd2669@columbia.edu